

Plate 1 - H.E. Damianos Archbishop of Sinaï Receiving Some Members of the Expert Team.




Plate 2 - Wadi Al-Arbain with Natural Vegetation.




Plate 3 - Nabataean Inscriptions in Wadi Al-Arbain.



Plate 4 - Nabi Haroun (Aron, Brother of Moses) Mausoleum on the Road to the St. Catherine Monastery



Plate 5 - Cypress Trees in Wadi Al-Arbain.




Plate 6 - Troglodyte House in the St. Catherine Area.




Plate 7 - Visitor Center Near the Entrance to the St. Catherine Monastery.




Plate 8 - Domesticated Cony (*Hyrax*) at the house of Mr. Ramadan, on Top of Safsafa Mountain



Plate 9 - Skull of *Hyaena* Shot in St. Catherine Area.



Plate 10 - Meeting of St. Catherine Area Stakeholders at the National Egyptian UNESCO Commission, 8 June 2000.

(All Plates photo by S. Ghabbour).