


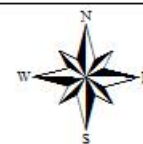



MAPA DE LOCALIZACIÓN

CONVENCIONES

-  Paque Nacional Natural Serranía de Chiribiquete
-  Drenajes
-  Limite Departamental

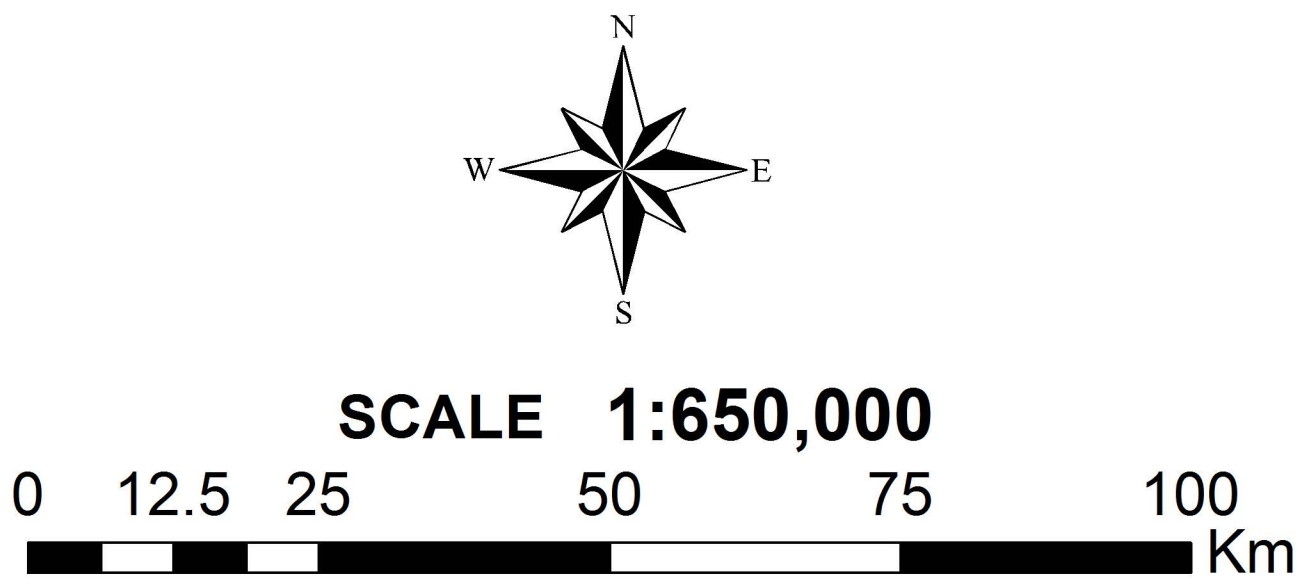




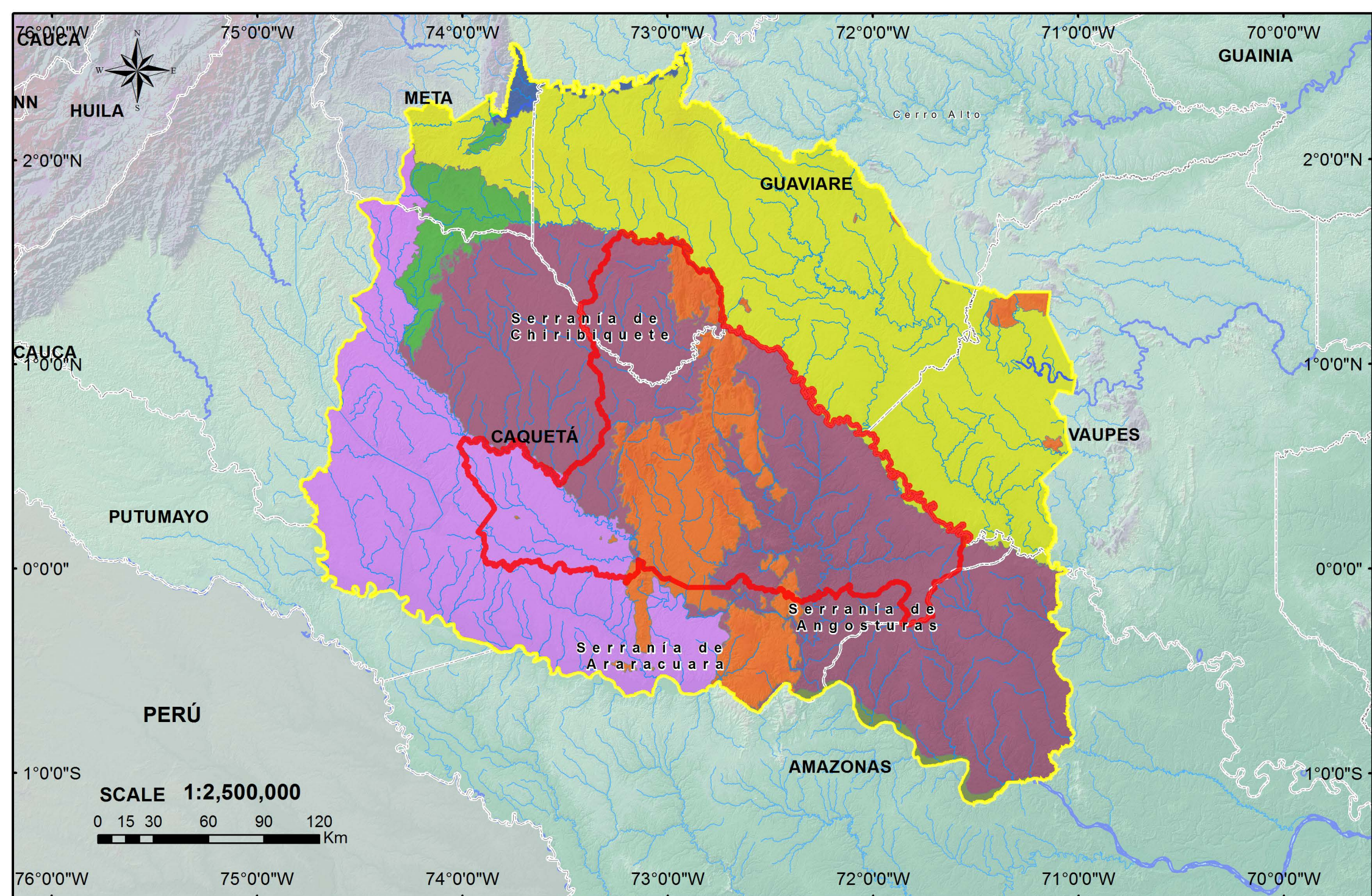
CHIRIBIQUETE: SITE NOMINATION TO THE WORLD HERITAGE LIST

LEGEND

- Chiribiquete National Park
- Buffer zone
- International Boundary
- Departament (State) Boundary
- Topographic contour
- Roads
- Rivers



COORDINATE SYSTEM: WGS 1984 UTM Zone 18N
WKID: 32618 Authority: EPSG
Projection: Transverse Mercator
False Easting: 500000.0
False Northing: 0.0
Central Meridian: -75.0
Scale Factor: 0.9996
Latitude Of Origin: 0.0
Linear Unit: Meter (1.0)



BIOGEOGRAPHIC DISTRICTS OF THE CHIRIBIQUETE SUBREGION

LEGEND

Biogeographic district

Ariari-Guayabero

Caguan

Complex, Hills, Plateaus and Outcrops of the Guyanese Shield

Complex Vaupés-Selvas del Vaupés and South of Guaviare

Huitoto

Macarena

Yarí Mirití-Sabanas del Yarí- Refugio

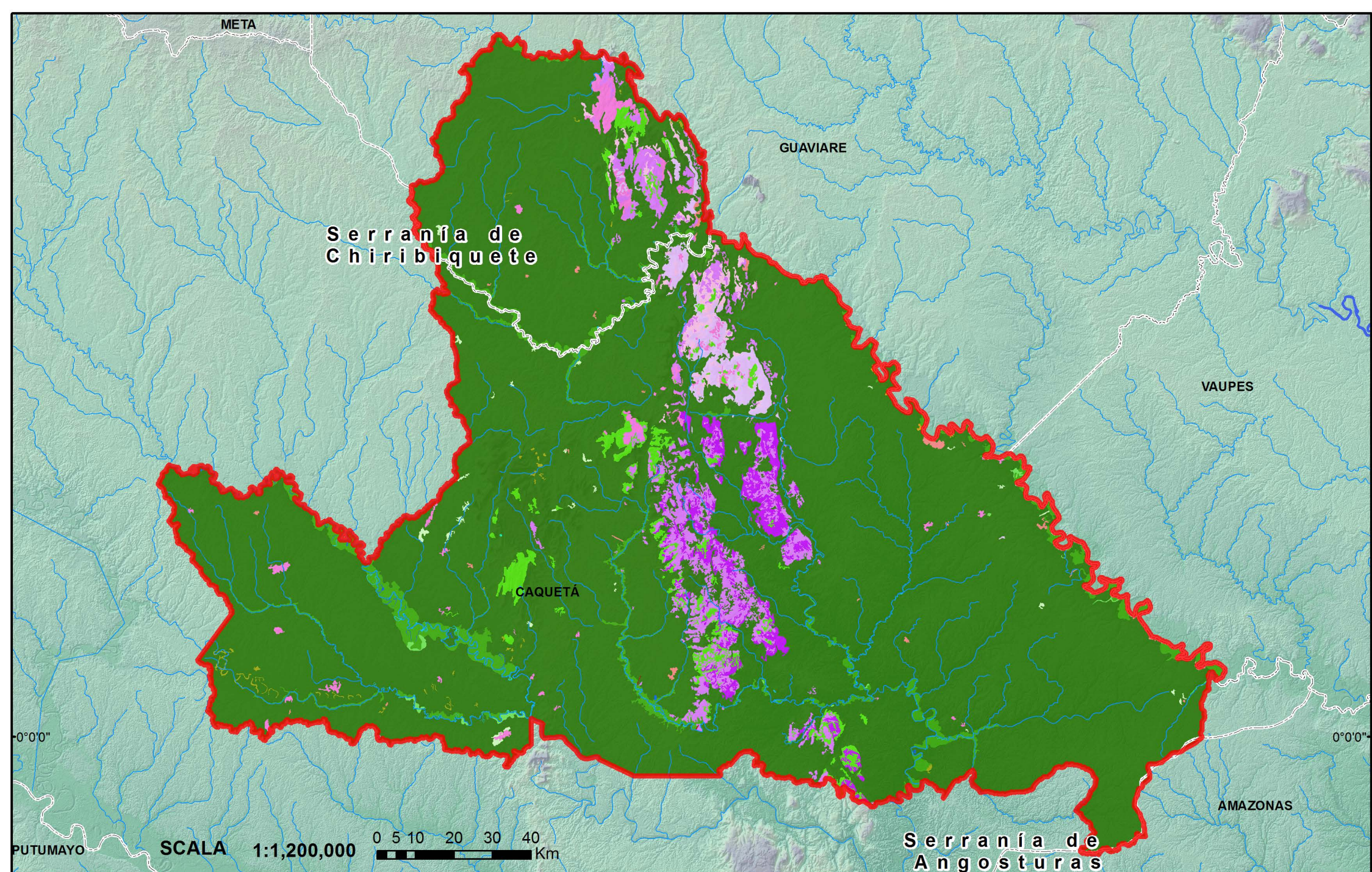
Yarí Mirití-Selvas del Yarí-Mirití

Chiribiquete National Park

Buffer zone

Department limits

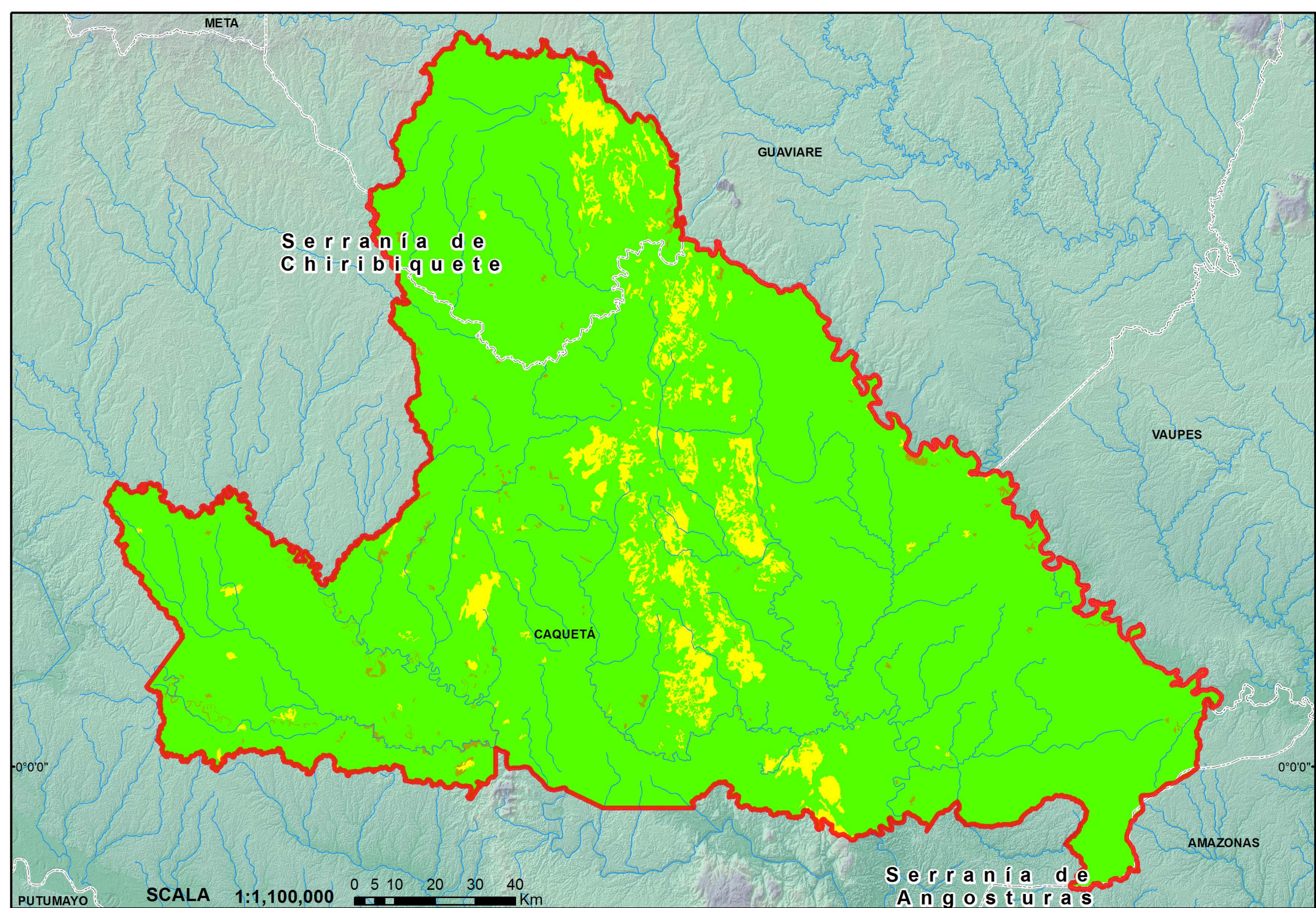
Rivers



CHIRIBIQUETE NATIONAL PARK 2012 YEAR LAND COVER

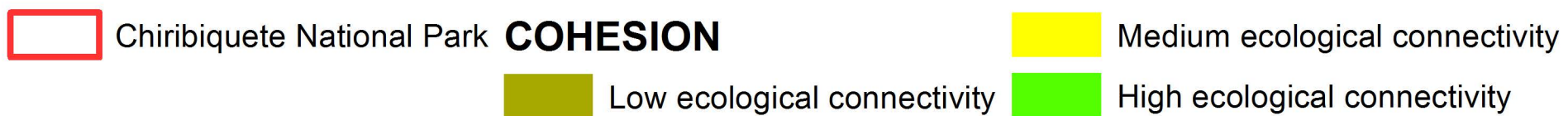
LEGEND

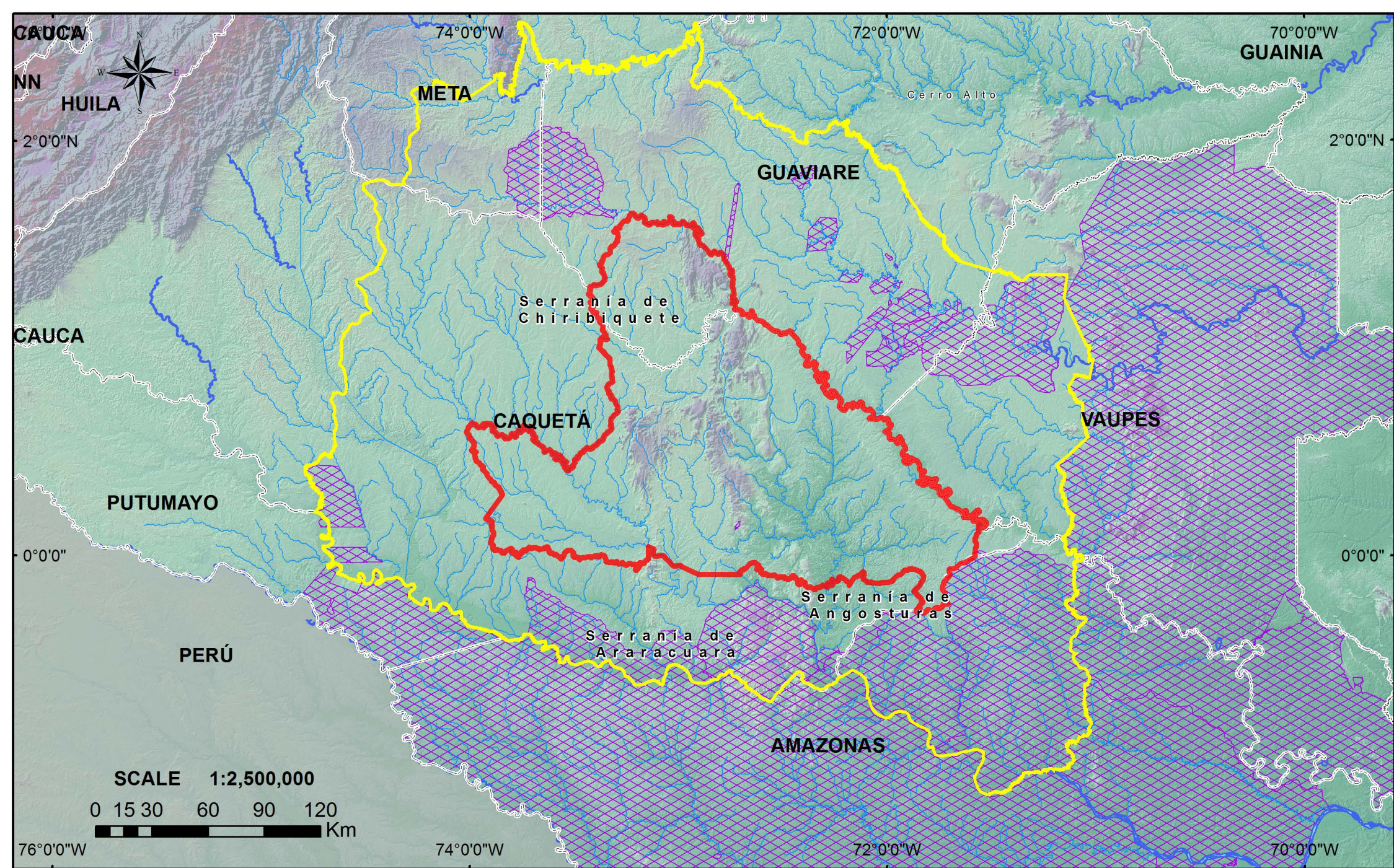
Chiribiquete National Park	Dense high flooded heterogeneous forest	Dense grass lands of dry lands with shrubs	Palms
Corine Land Cover 2012	Dense low forest of dry land	Dense grass lands of dry lands without bushes	Rivers
Airport	Dense low flooded forest	Dense grass lands without trees	Bare and degraded lands
Open Mesophyll Bushes	Fragmented forest with secondary vegetation	Natural wetlands	Secondary forest
Dense Bushes	Open grass land over rocks	Mosaic of crops, pastures and natural areas	Swamps
Dense high forest of dry land	Dense grass land of wooded land	Mosaic of grasses with natural spaces	



CHIRIBIQUETE NATIONAL PARK COHESION





LEGEND

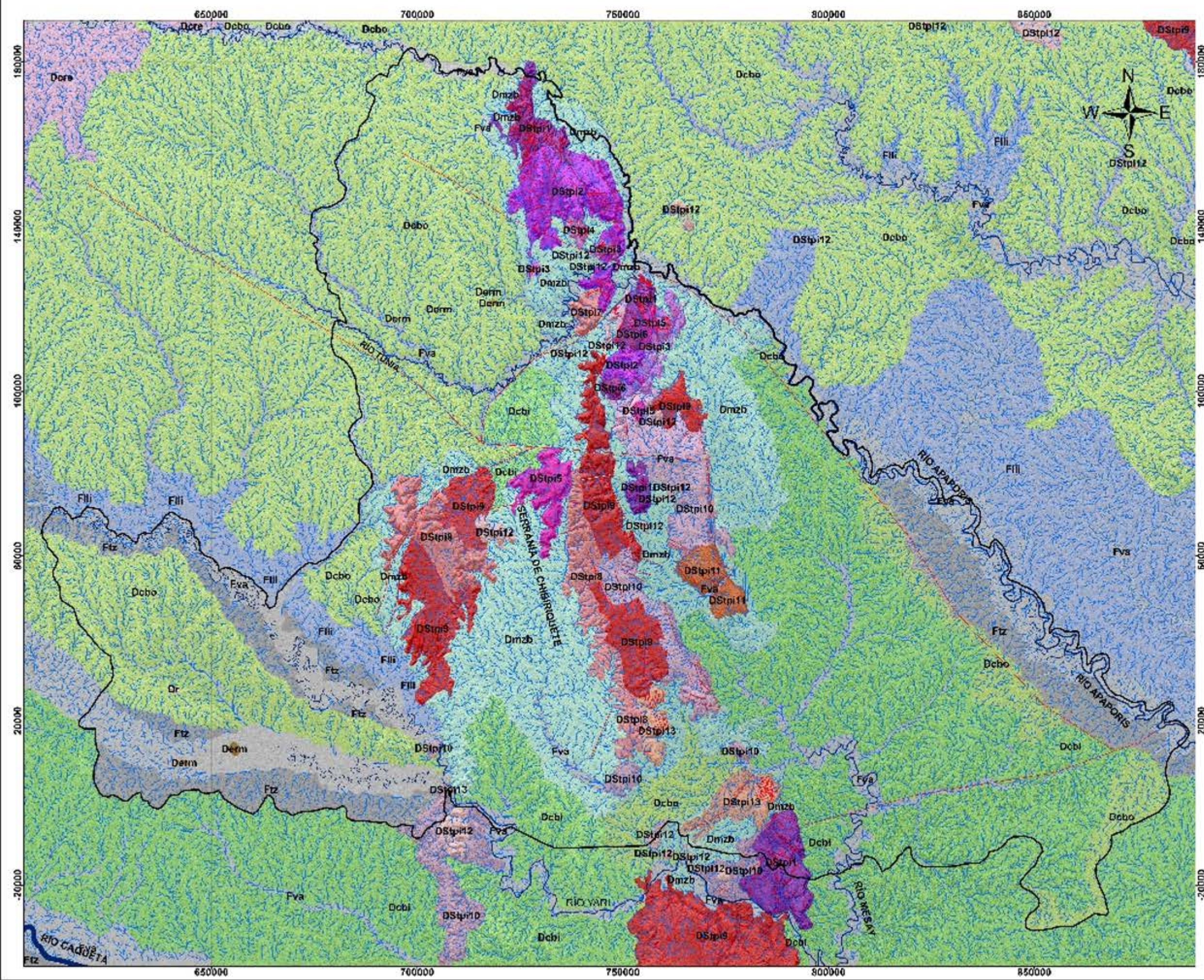




INDIGENOUS RESERVATION LOCATION

LEGEND

-  Indigenous reservation
-  Buffer zone
-  Chiribiquete National Park
-  Department limit



**MINCULTURA**

**FUNDACIÓN
HERENCIA
AMBIENTAL
CARIBE**

**PARQUES
NACIONALES**



MAPA GEOMORFOLÓGICO PARQUE NATURAL DE CHIRIBIQUETE

CONVENCIONES

**PROVINCIA GEOMORFOLÓGICA
SERRANÍA DE CHIRIBIQUETE**
UNIDADES GEOMORFOLÓGICAS
UNIDADES DE ORIGEN DENUDACIONAL ESTRUCTURAL
MESETAS - TEPUYES

- DStpi1. Tipo 1
- DStpi2. Tipo 2
- DStpi3. Tipo 3
- DStpi4. Tipo 4
- DStpi5. Tipo 5
- DStpi6. Tipo 6
- DStpi7. Tipo 7
- DStpi8. Tipo 8
- DStpi9. Tipo 9
- DStpi10. Tipo 10
- DStpi11. Tipo 11
- DStpi12. Tipo 12
- DStpi13. Tipo 13

UNIDADES DE ORIGEN DENUDACIONAL

- Dmzb. Planicies aterrazadas denudadas
- Dcre. Colinas rocosas erosionadas

**PROVINCIA GEOMORFOLÓGICA
SABANAS DE LA AMAZONÍA**
UNIDADES DE ORIGEN DENUDACIONAL

- Dobi. Colinas y planicies irregulares
- Dobo. Colinas y planicies onduladas
- Derm. Erosión y remoción en masa
- Dr. Colina residual

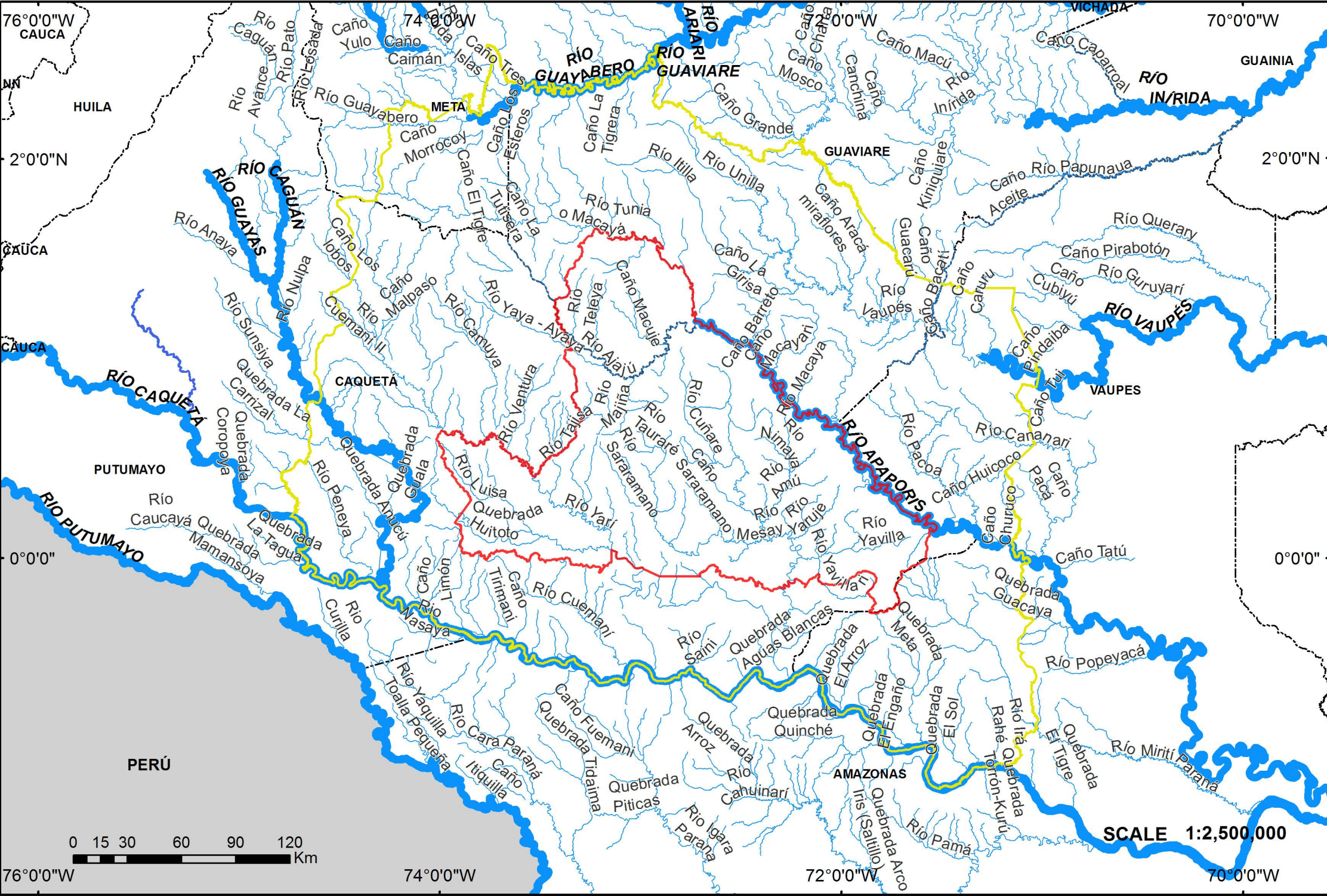
UNIDADES DE ORIGEN FLUVIAL

- Fvalli. Vallo aluvial
- Fili. Llanura de inundación
- Ftz. Terraza aluvial

**Elaborado por
GERMÁN VARGAS CUERVO**
2016





0 5 10 20 30 40 Kilómetros

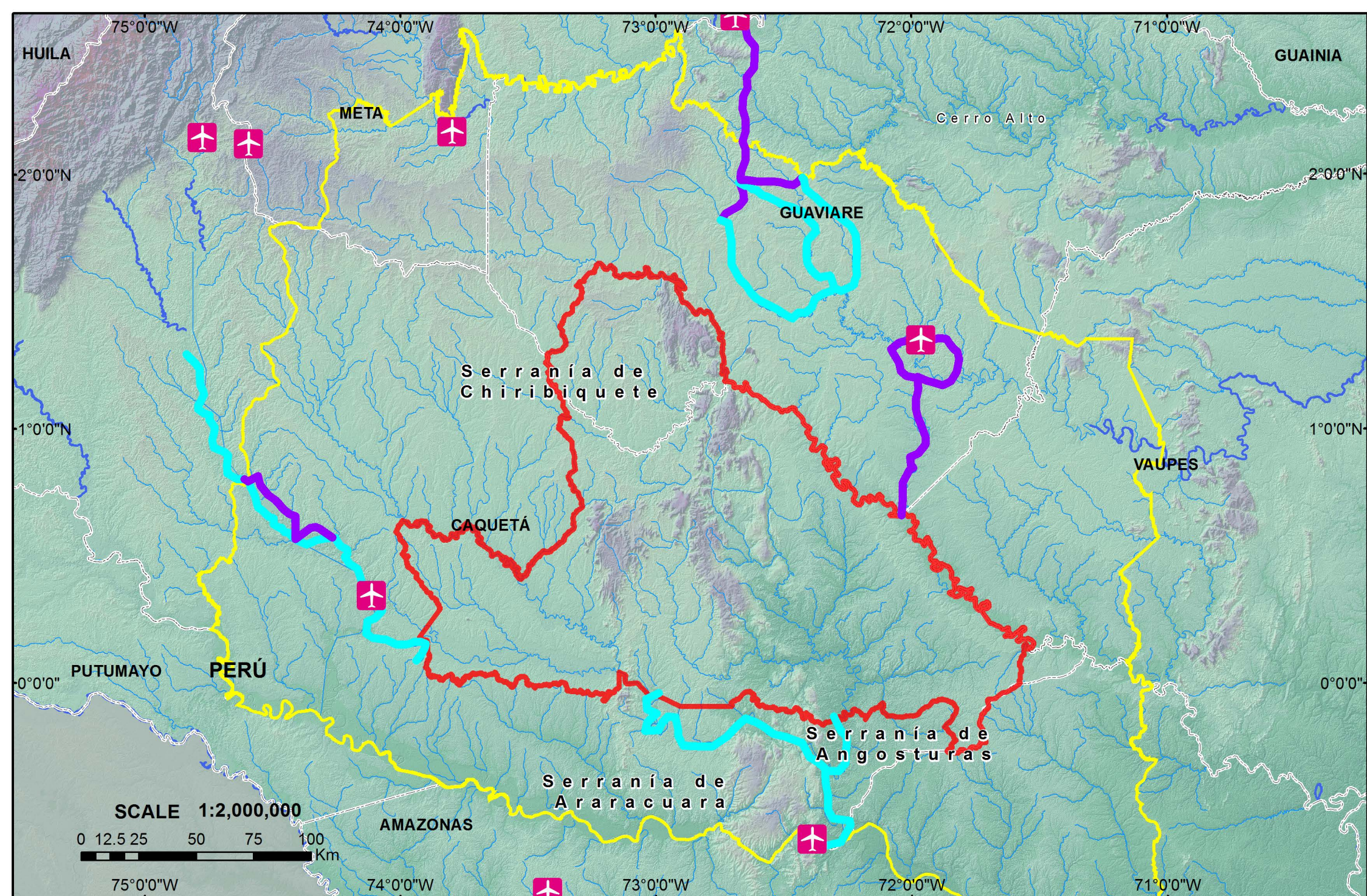
Proyección: UTM, Esferoide WGS84,
Datum WGS84, UTM zona 18 Norte



LEGEND

HYDROLOGICAL MAP

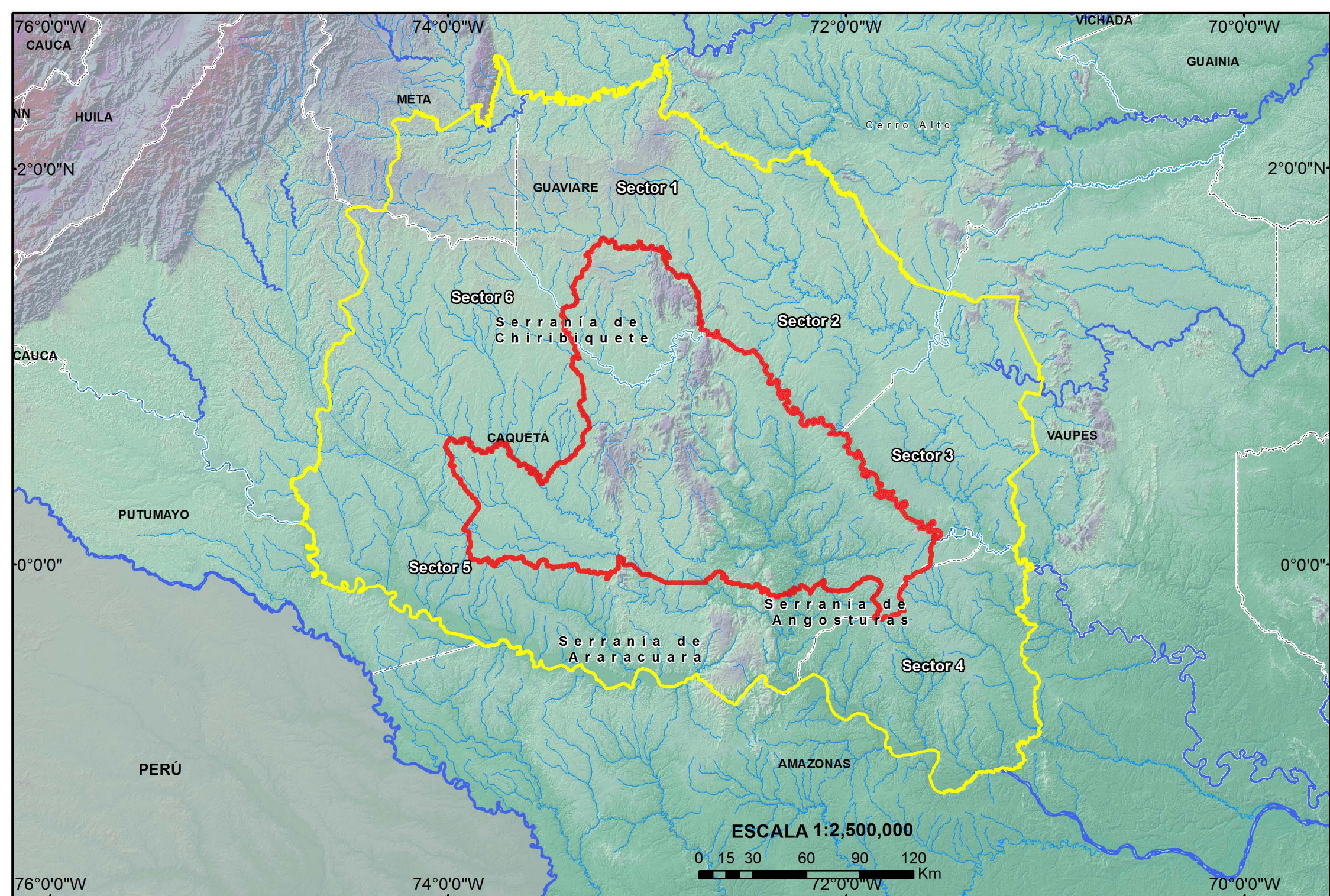
-  Buffer zone
-  Chiribiquete National Park
-  Hydrological network
-  Department limits



MAP OF THE LAND AND RIVER ACCESS POINTS TO THE SERRANÍA DE CHIRIBIQUETE NATIONAL NATURAL PARK

LEGEND

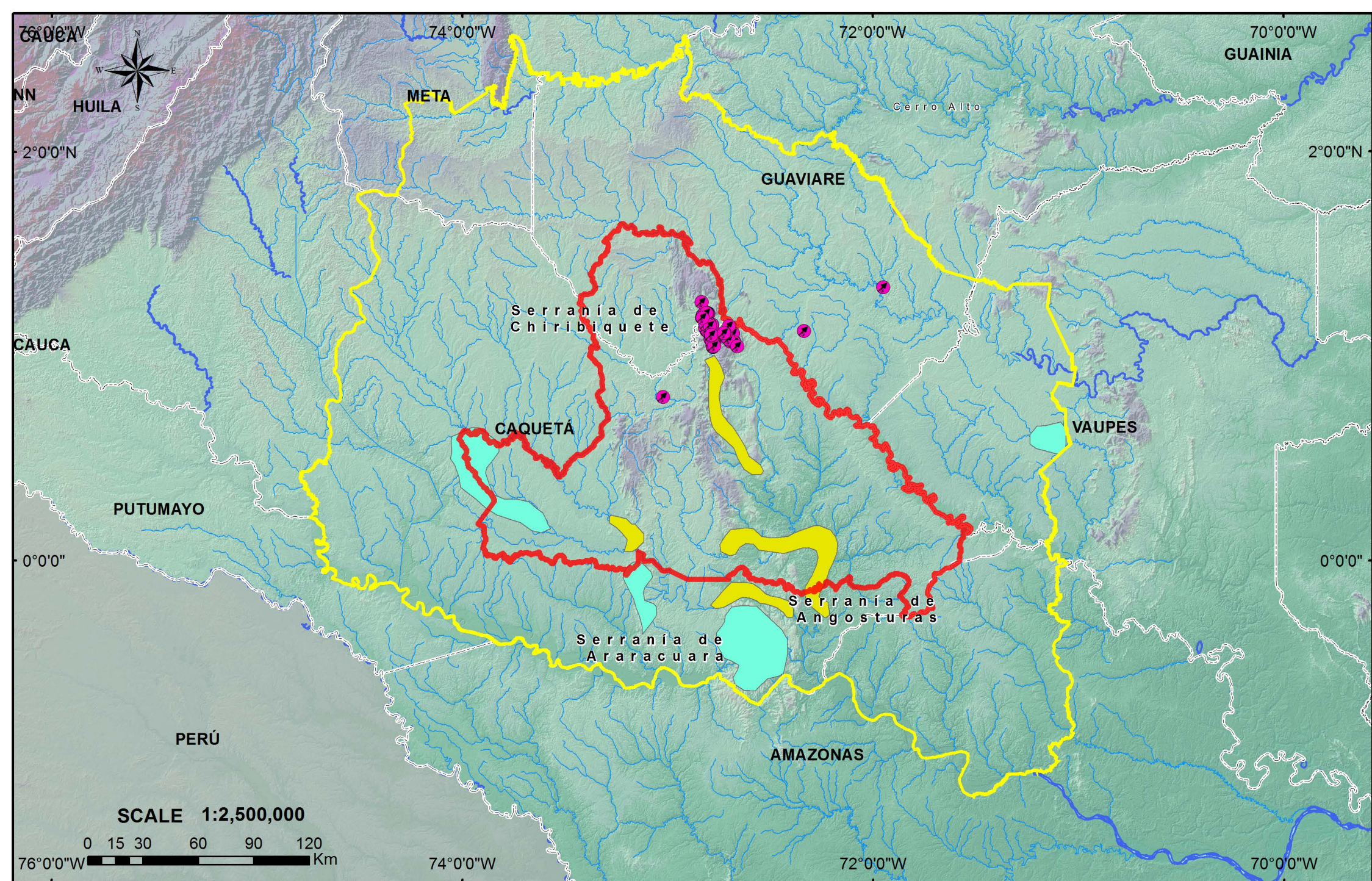
	Chiribiquete National Park		Water		Department limits
	Buffer zone		Land		Rivers
✈	Punto de acceso				



SECTOR MANAGEMENT FOR THE BUFFER ZONE

LEGEND

- | | | | |
|---|----------------------------|---|-------------------|
|  | Chiribiquete National Park |  | Rivers |
|  | Buffer Zone |  | Department limits |



LOCATION OF SITES AND AREAS OF CULTURAL INTEREST IN THE CHIRIBIQUETE NATIONAL PARK AND ITS AREA BUFFER ZONE

LEGEND

Potential archaeological zones

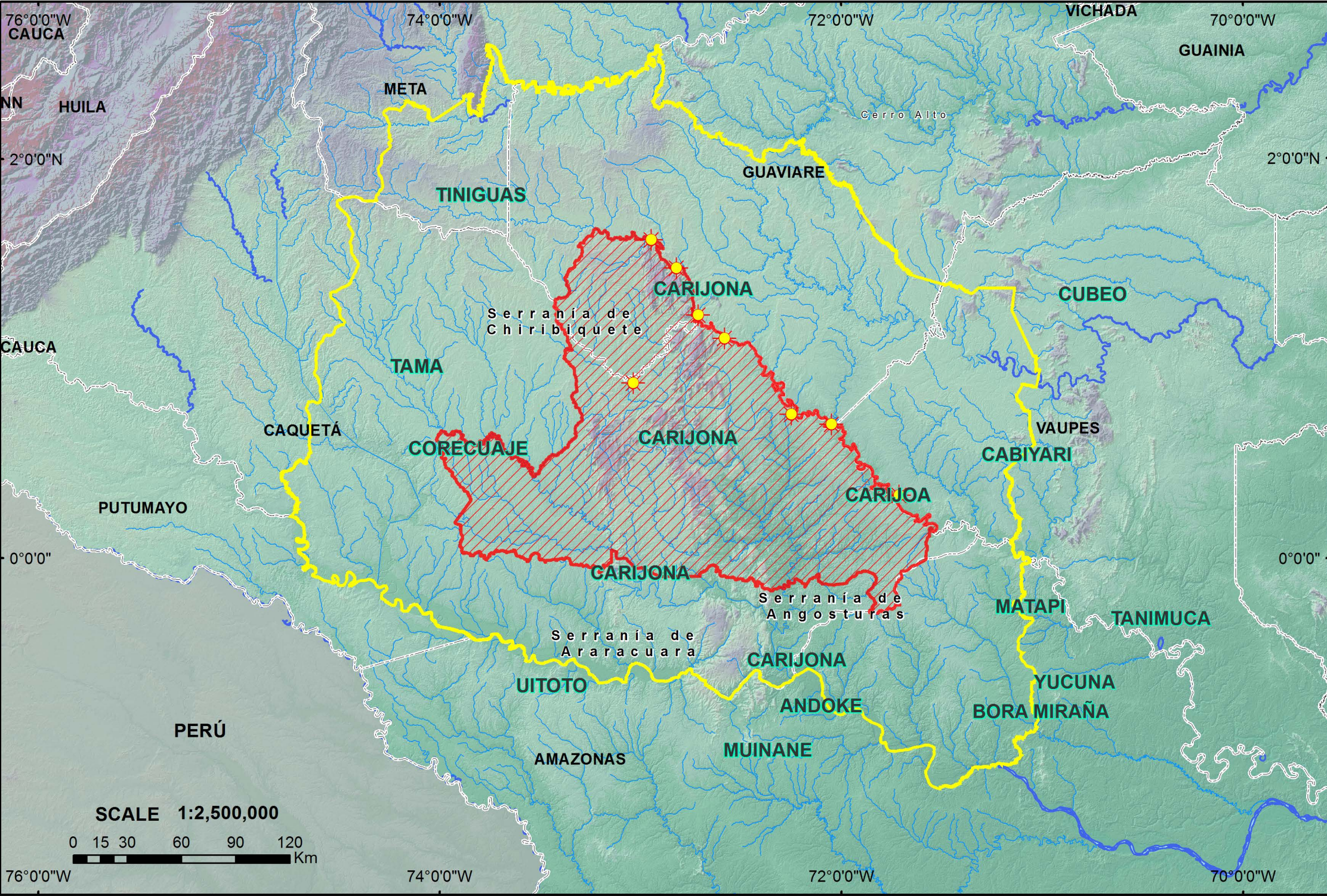
- Petroglyphs
- pictography

- Archaeological sites

- Chiribiquete National Park
- Buffer zone

- Department limits

- Rivers



ETNOHISTORICAL AND ETHNOGRAPHIC MAP

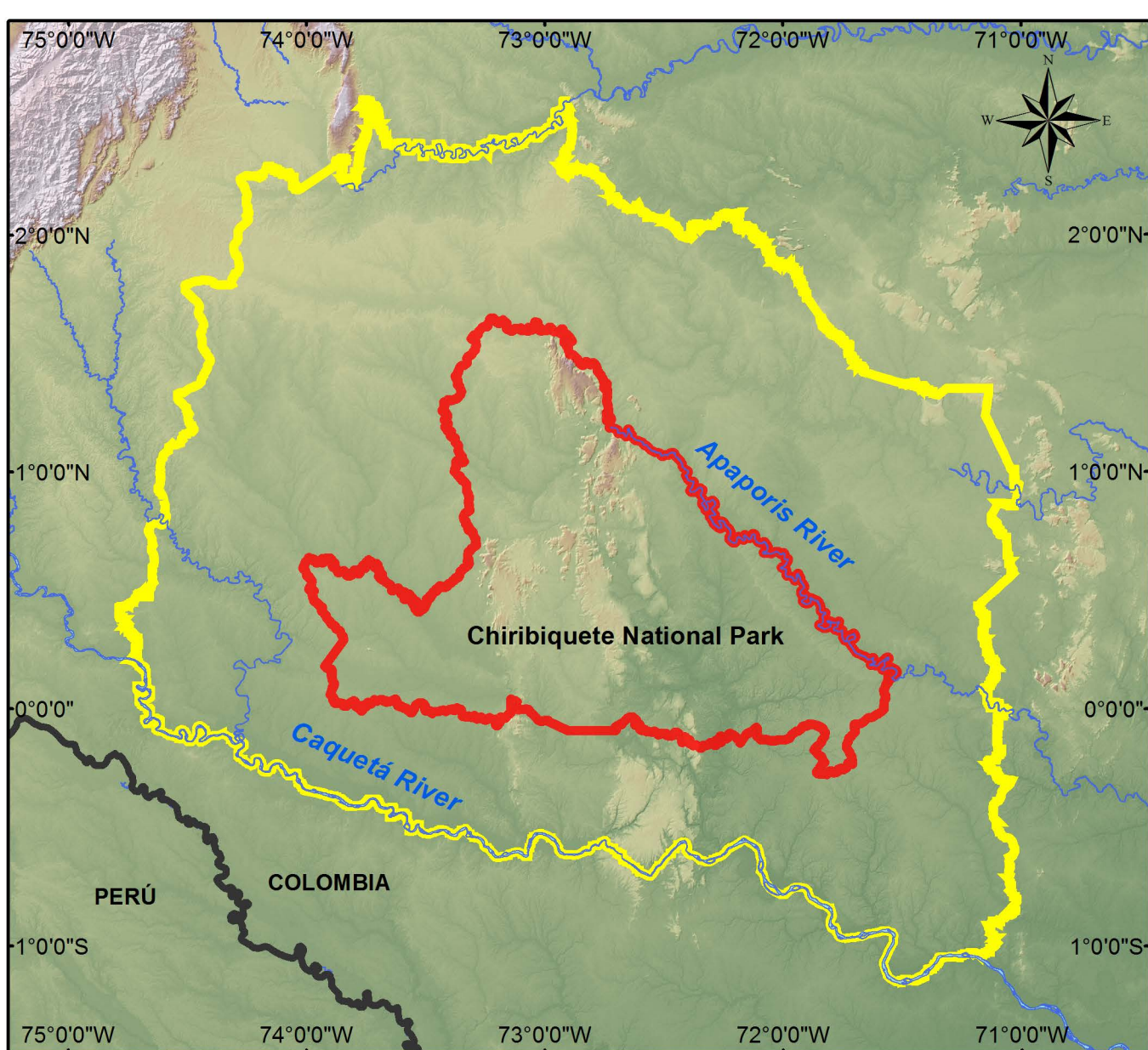
LEGEND

-  Malokas
-  Chiribiquete National Park
-  Buffer zone
-  Department limits
-  Rivers



COORDINATE SYSTEM: WGS 1984 UTM Zone 18N
WKID: 32618 Authority: EPSG
Projection: Transverse Mercator
Linear Unit: Meter (1.0)





LOCATION MAP

Legend

- Chiribiquete National Park
- Buffer zone
- Colombia boundary
- Rivers

SCALE 1:3,000,000

0 15 30 60 90 120 Km

**LOCATION OF COLOMBIA
IN SOUTH AMERICA**



**LOCATION OF CHIRIBIQUETE
IN COLOMBIA**

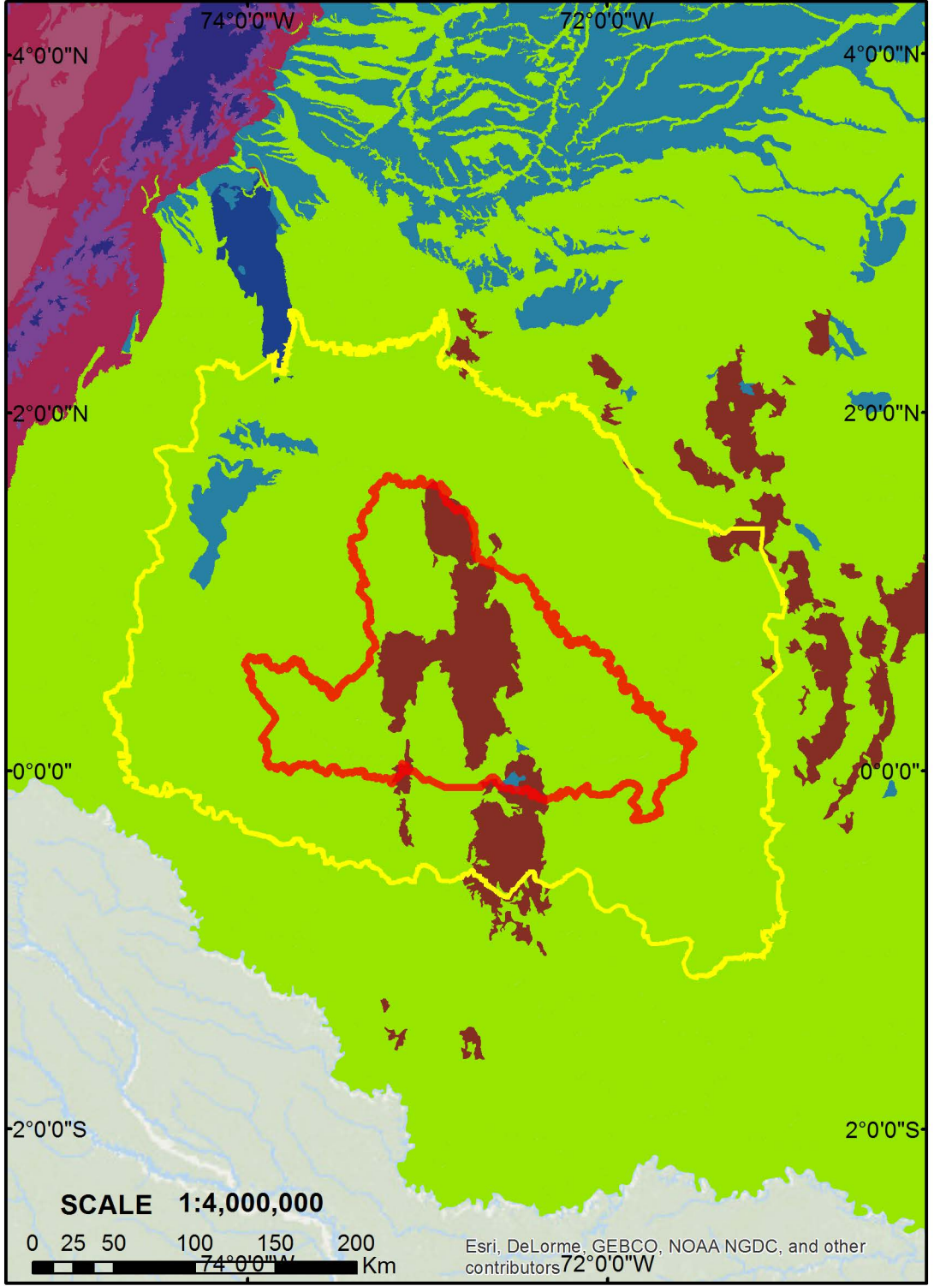
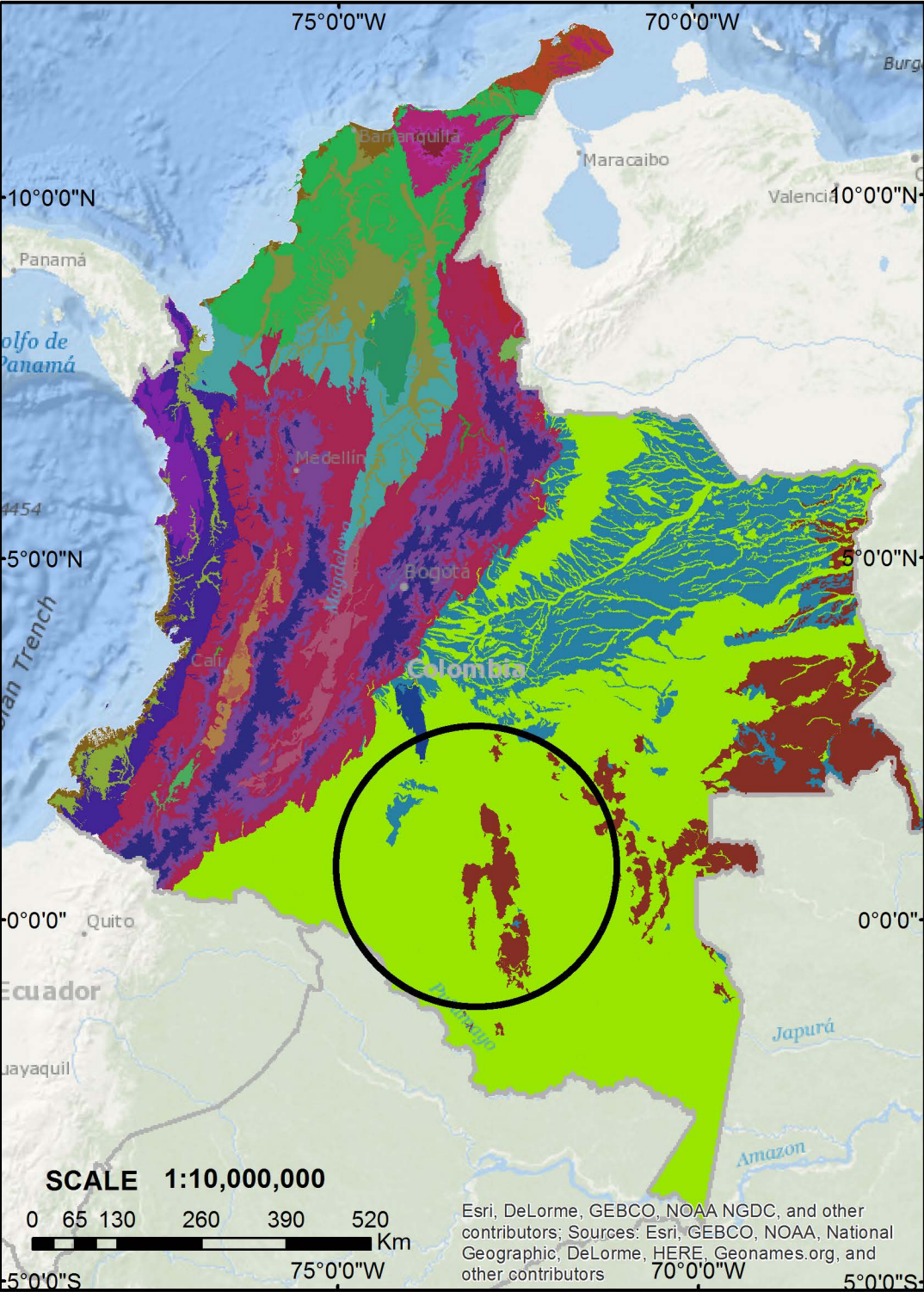


MINCULTURA



FUNDACIÓN
HERENCIA
AMBIENTAL
CARIBE

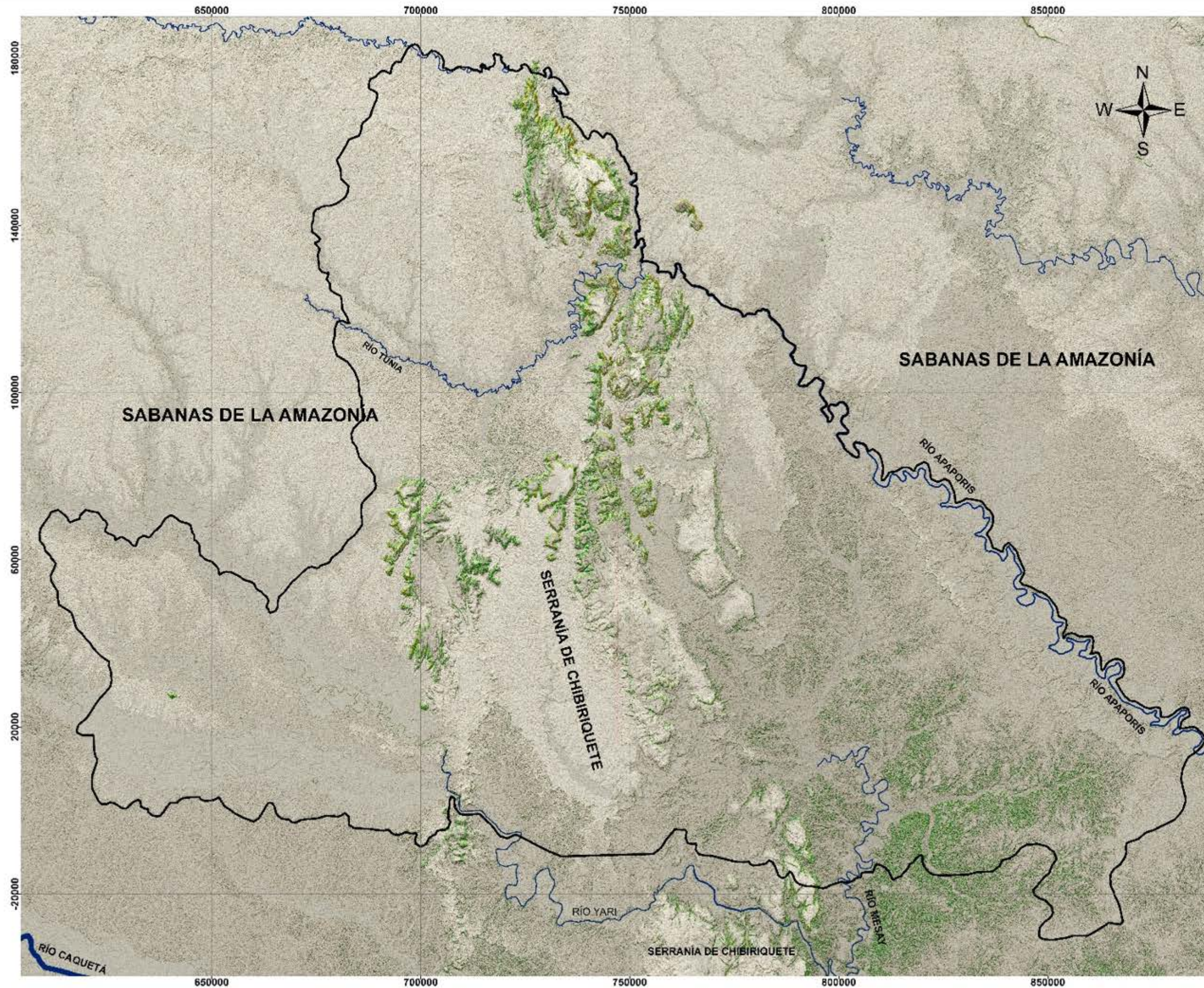
COORDINATE SYSTEM: WGS 1984
UTM Zone
Projection: Transverse Mercator
Linear Unit: Meter (1.0)



COLOMBIA BIOMES

LEGEND

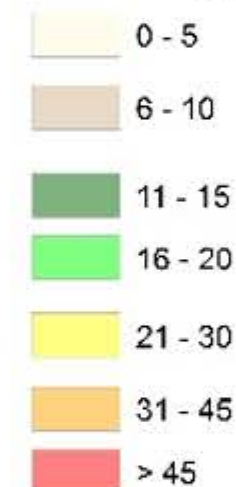
- | | | | |
|-----------------------------------|-----------------------|--------------------------------------|----------------------------|
| Biome | La Macarena Orobiome | Amazonia and Orinoquia Peinobiome | Chiribiquete National Park |
| Amazon and Orinoquia Helobiome | Andes high Orobiome | High Magdalena Orobiome | Buffer zone |
| Magdalena and Caribbean Helobiome | Andes low Orobiome | Amazonia and Orinoquia wet Zonobiome | |
| Amazonia and Orinoquia Litobiome | Andes medium Orobiome | | |



MAPA DE INCLINACIÓN DE LA PENDIENTE

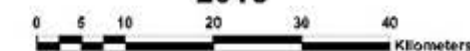
CONVENCIONES

INCLINACIÓN DE LA PENDIENTE EN GRADOS



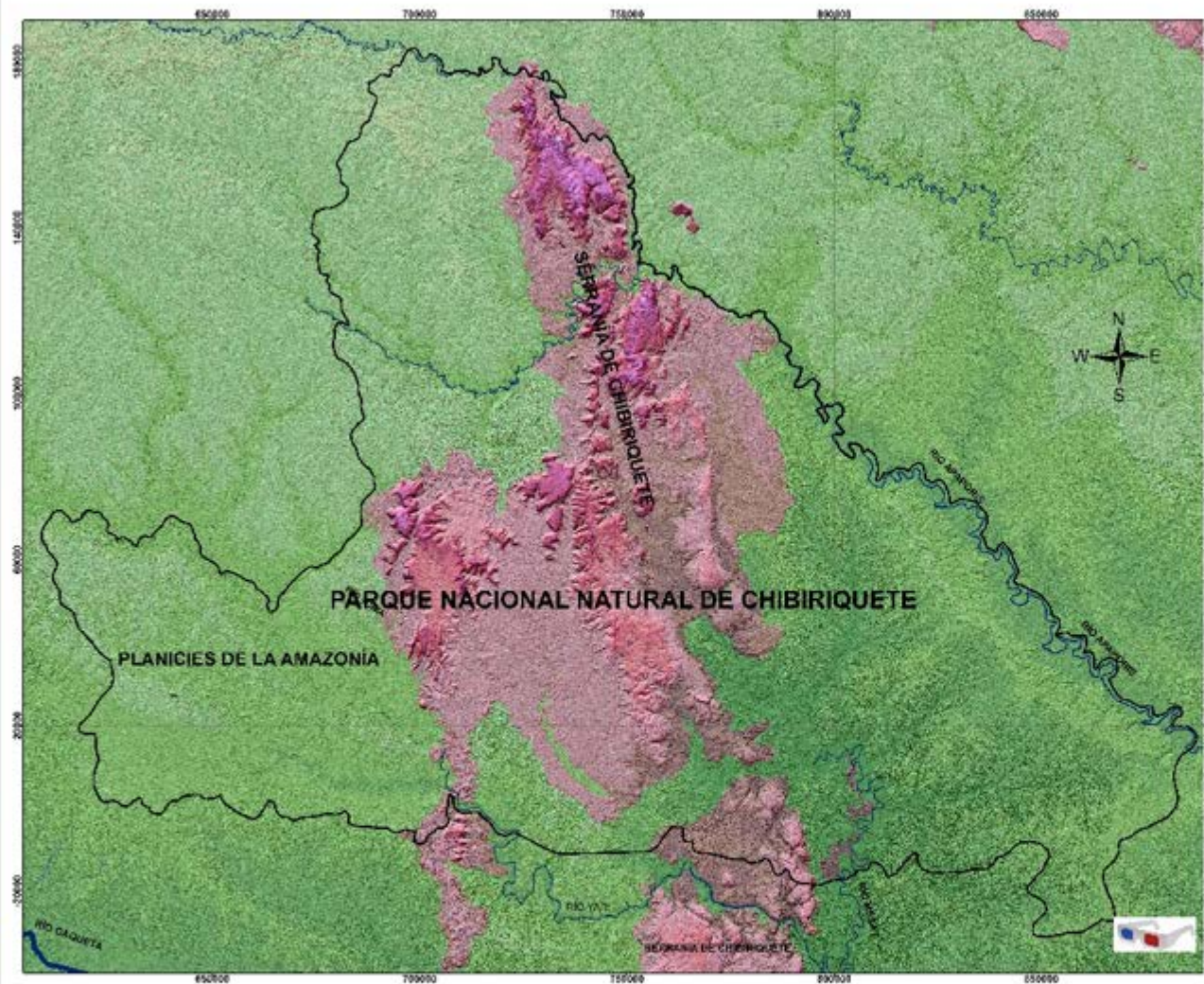
Elaborado por
GERMÁN VARGAS CUERVO

2016



MODELO DIGITAL DE TERRENO CON PROCESO DE SOMBRAS EN COLOR Y ANAGLIFO. FUENTE DTM ASTER DE 12,5 M/PIXEL

Proyección: UTM, Esferoide WGS84,
Datum WGS84, UTM zona 18 Norte



 **MINCULTURA**



MAPA DE LOCALIZACIÓN GEOLÓGICA

 LIMITE ÁREA PARQUE NATURAL DE CHIRIQUETE

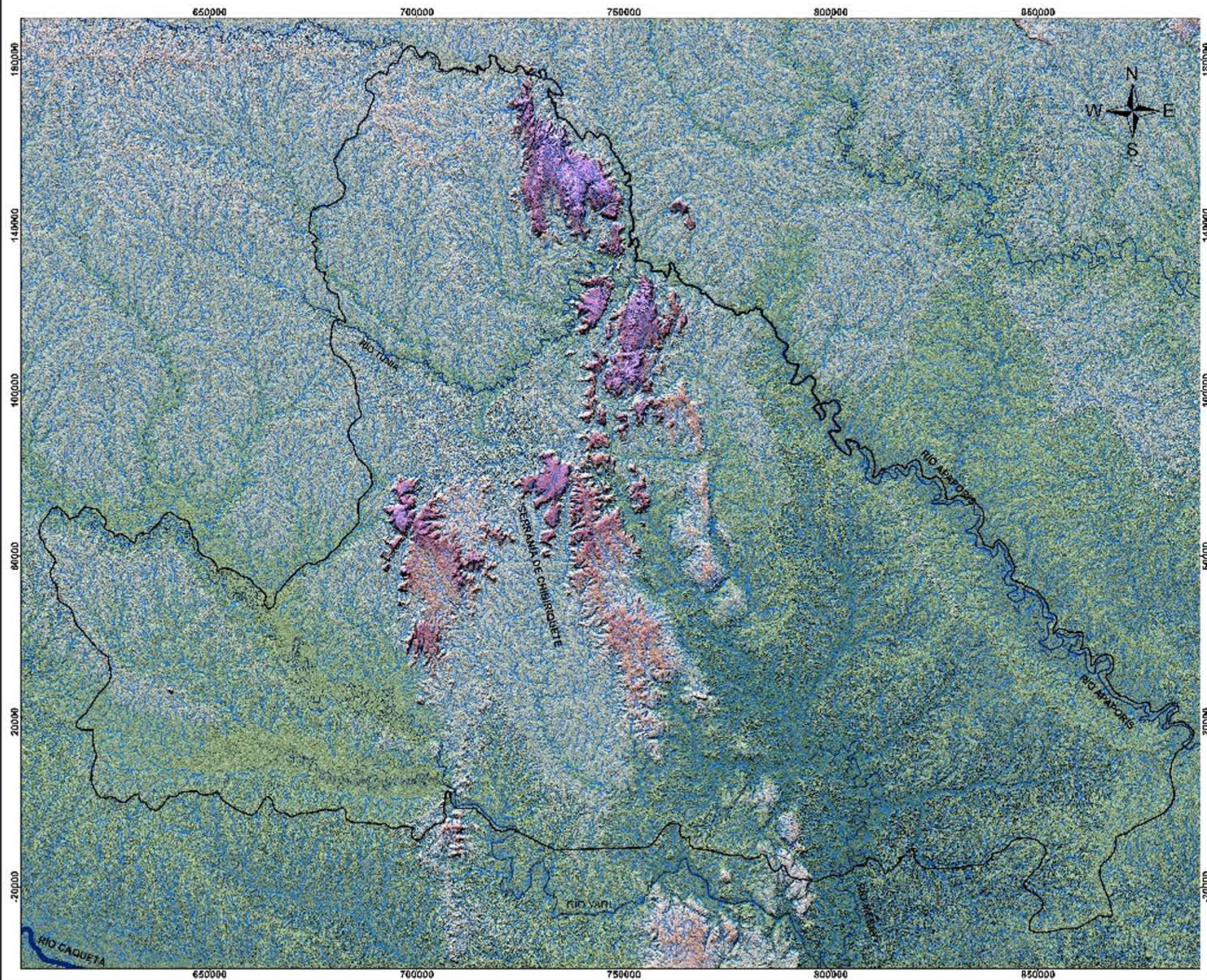


Elaborado por
GERMÁN VARGAS CUERVO
2016





WGS 84 DATUM, 10° 34' 10" S - 73° 00' 00" W PROY. SIG. 34
SISTEMA DE COORDINADAS UTM ZONA 18N
ESCALA DE 1:250,000, BASES DE DATOS DE SATELITE
TERRESTRE, FISIOGRAFICO

Proyección: UTM, Esferoide WGS84,
Datum WGS84, UTM zona 18 Norte



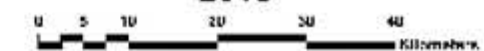
MAPA DE RED DE DRENAJES

CONVENCIONES

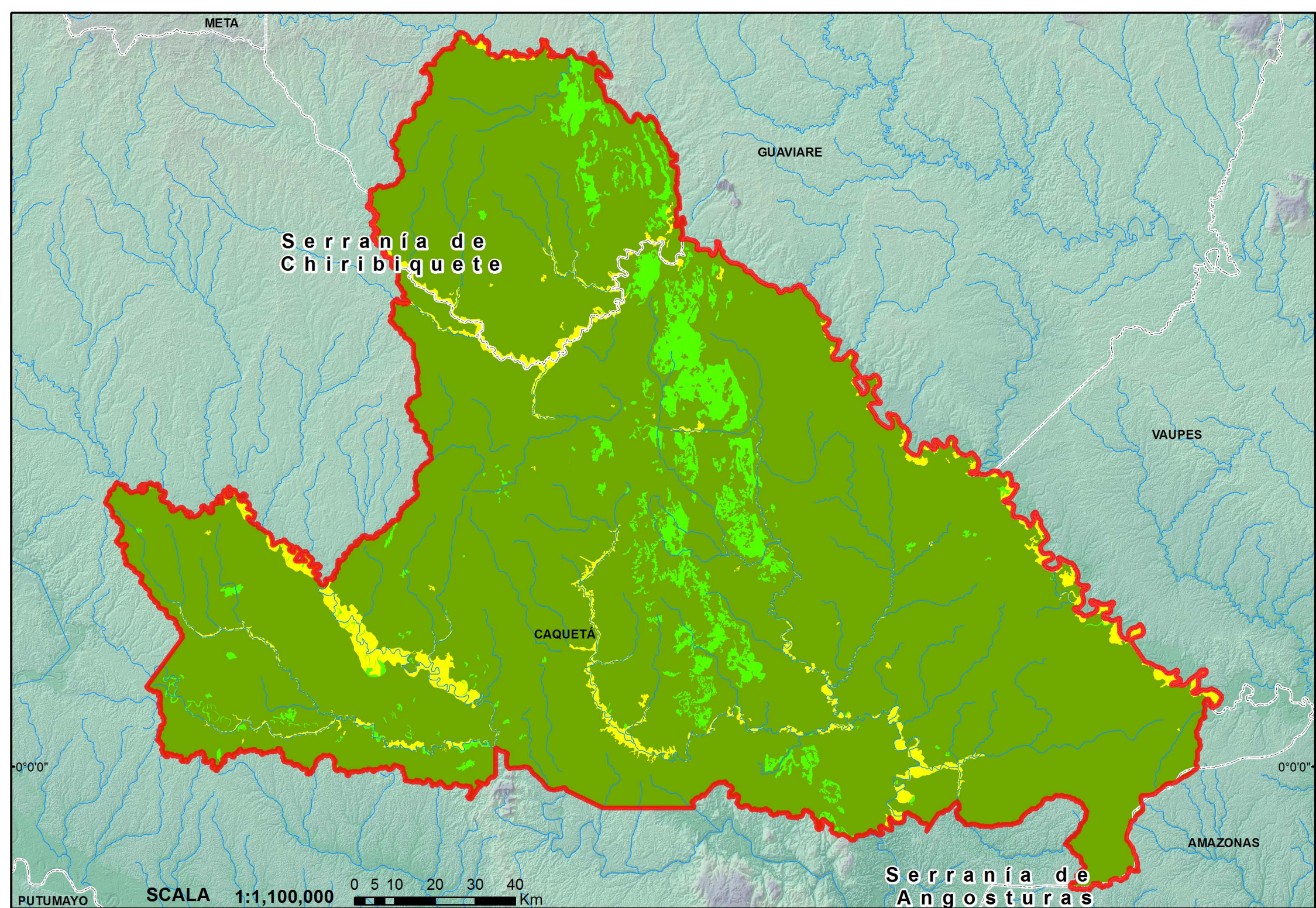
-  LIMITE ÁREA PARQUE NATURAL DE CHIRIQUETE
-  DRENAJE

Elaborado por
GERMÁN VARGAS CUERVO

2016



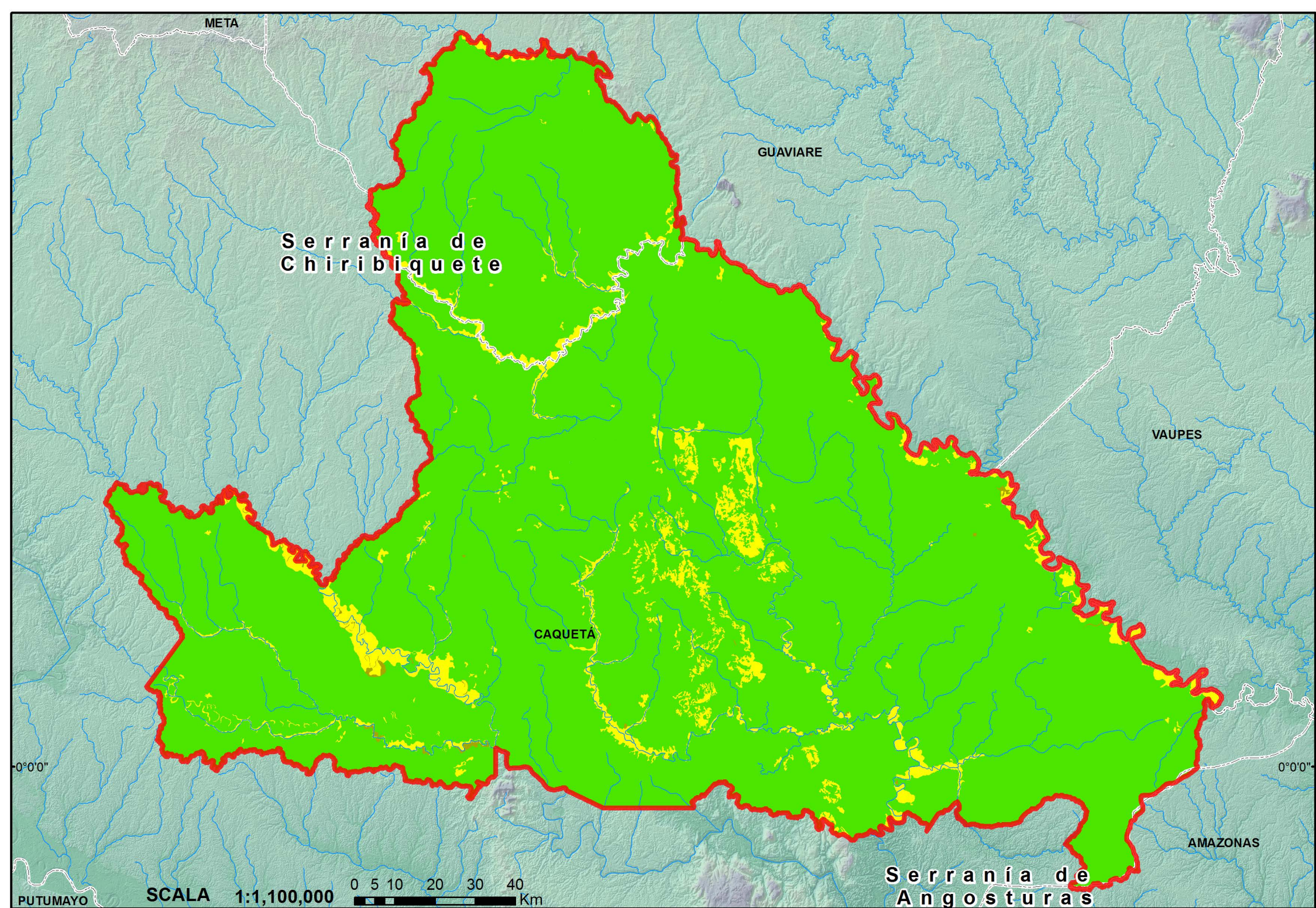
Proyección: UTM, Esferoide WGS84,
Datum WGS84, UTM zona 18 Norte

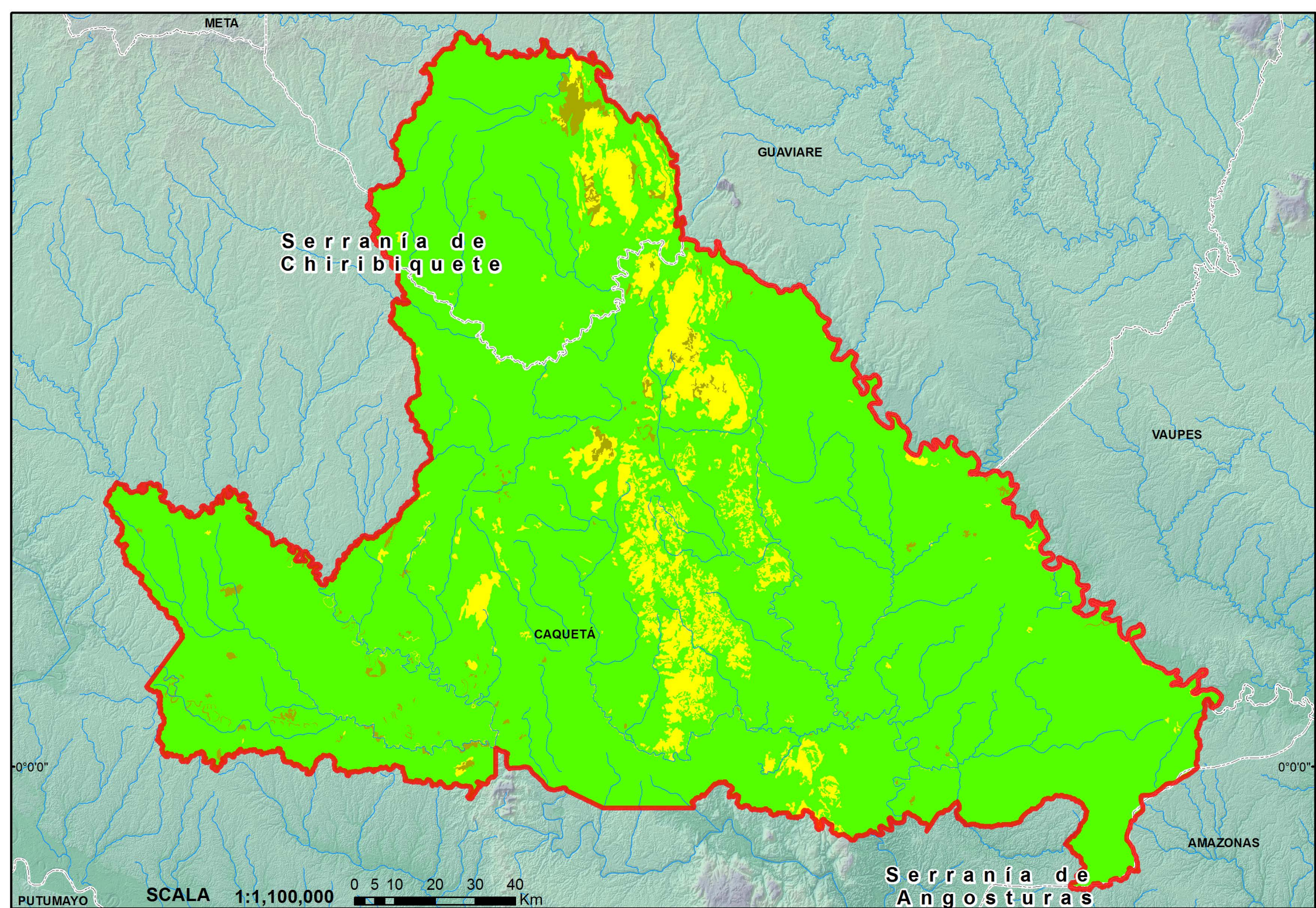


CHIRIBIQUETE NATIONAL PARK NUMBER OF PATCHES

LEGEND



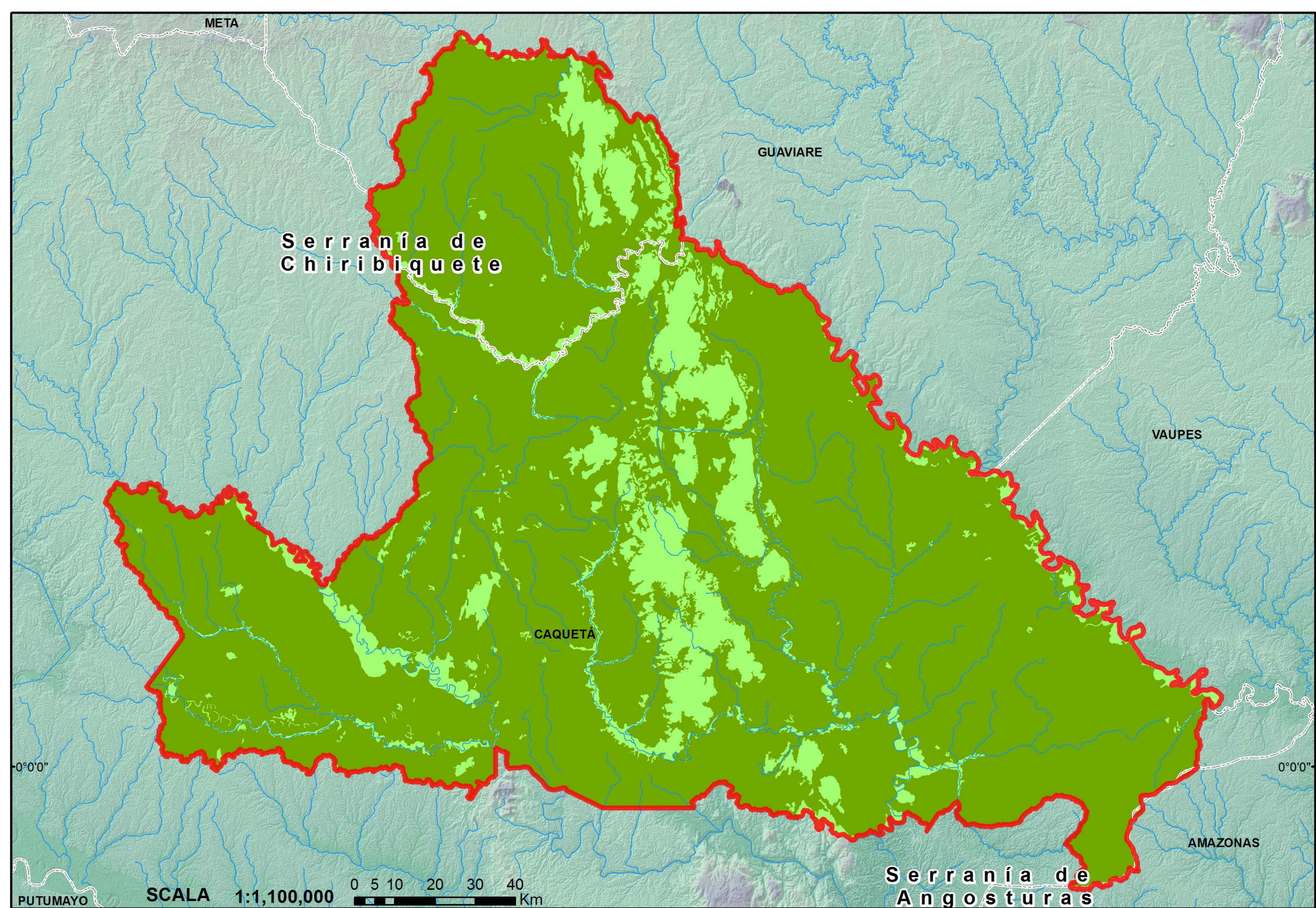




CHIRIBIQUETE NATIONAL PARK CONTINUITY




LEGEND

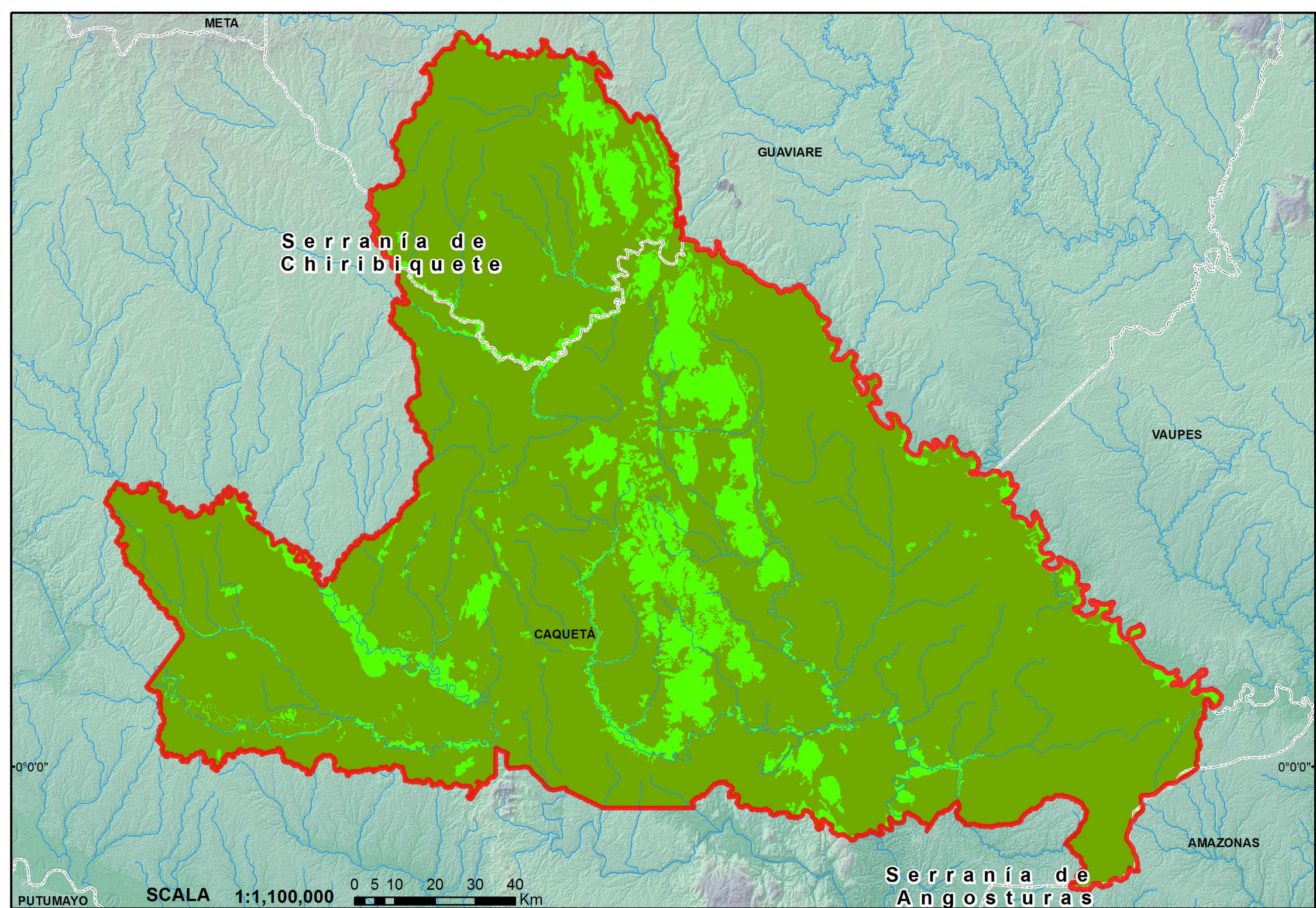
- Chiribiquete National Park
- High continuity of natural flows
- Low continuity of natural flows
- Medium continuity of natural flows



CHIRIBIQUETE NATIONAL PARK LAND COVER HETEROGENEITY

LEGEND


-  Chiribiquete National Park
- Heterogeneity**
-  Natural Corridor structure
 -  Matrix of Forests in Structural Plains



CHIRIBIQUETE NATIONAL PARK PATCHES INDEX

LEGEND

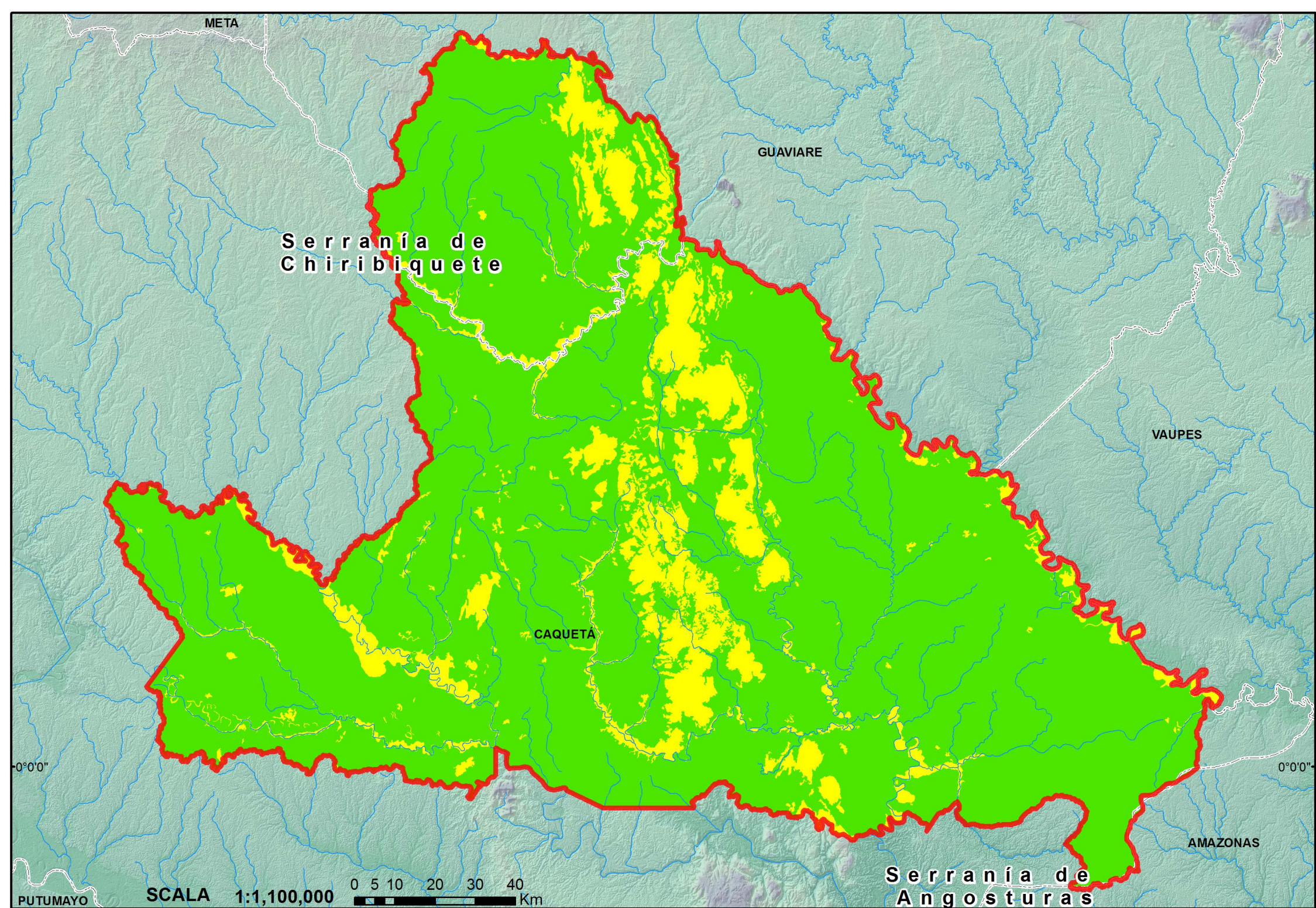
-  Chiribiquete National Park
-  Low structural level
-  High structural level



CHIRIBIQUETE NATIONAL PARK SPATIAL CONFIGURATION

LEGEND

- Chiribiquete National Park
- Natural homogeneous corridors
- Dominant forest matrix



CHIRIBIQUETE NATIONAL PARK STATE ANALYSIS

LEGEND



Chiribiquete National Park

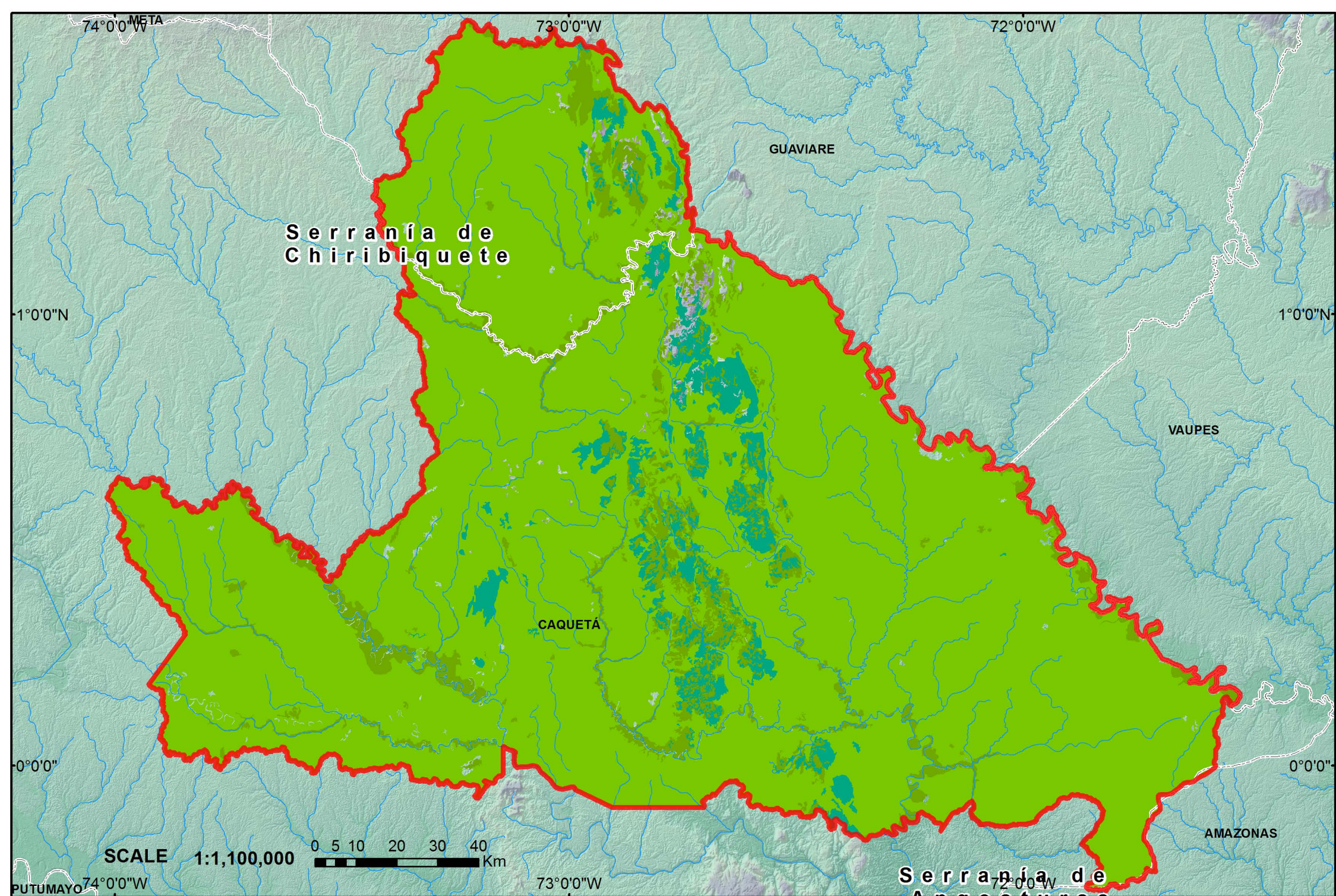
State analysis



Medium - Natural Ecological Corridors














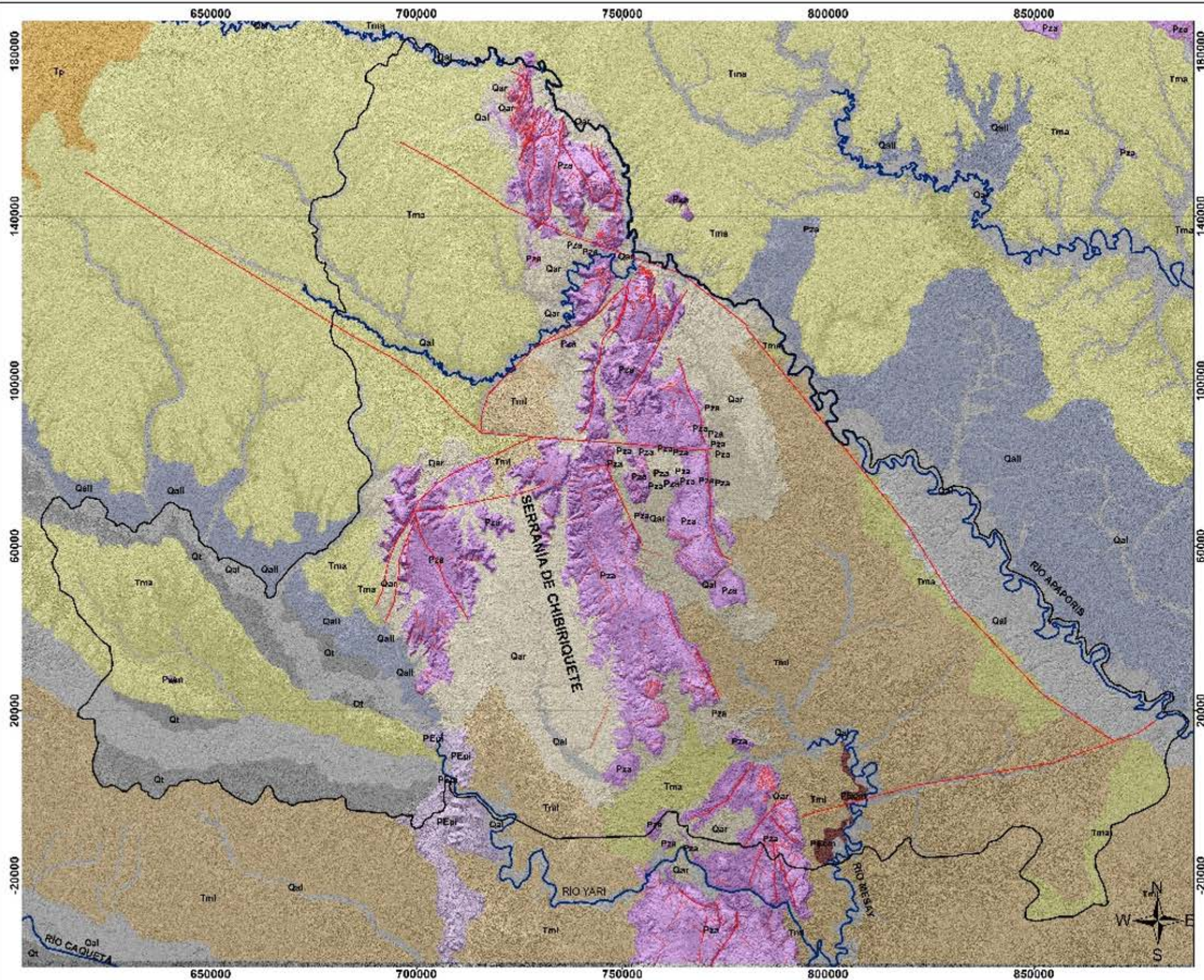
High - Natural Ecological Corridors



CHIRIBIQUETE NATIONAL PARK INTEGRITY ANALYSIS

LEGEND

	Chiribiquete National Park		Dense high flooded heterogeneous forest		Dense grass lands of dry lands without trees
	Dense high forest of dry land		Dense grass lands of dry lands with trees		Open grass land over rocks
	Dense low flooded forest		Dense grass lands of dry lands with shrubs		Dense low forest of dry land
	Dense Bushes		Dense grass lands of dry lands without bushes		



MAPA GEOLÓGICO ESTRUCTURAL PARQUE NATURAL DE CHIRIBIQUETE

CONVENCIONES CUATERNARIO

- Qal. Depósitos aluviales
- Qt. Depósitos de terrazas aluviales
- Qall. Depósitos de llanuras de inundación
- Qar. Arenas residuales blancas cuarzosas de grano medio a conglomeráticas

TERCIARIO

- Tma. Terciario arenoso de la amazonia
- Tml. Terciario lutítico de la amazonia
- Tp. Terciario de la Macarena. Lutitas y cuarzoarenitas

PALEOZOICO

- Pzsn. Sienita Nefelinica de San Jose del Guaviare
- Pza. Formación Araracuara. Areniscas cuarzosas

PRECAMBRICO

- PEpi. Formación Piraparaná. Rocas volcanosedimentarias
- PEcm. Complejo Migmatítico del Mitu

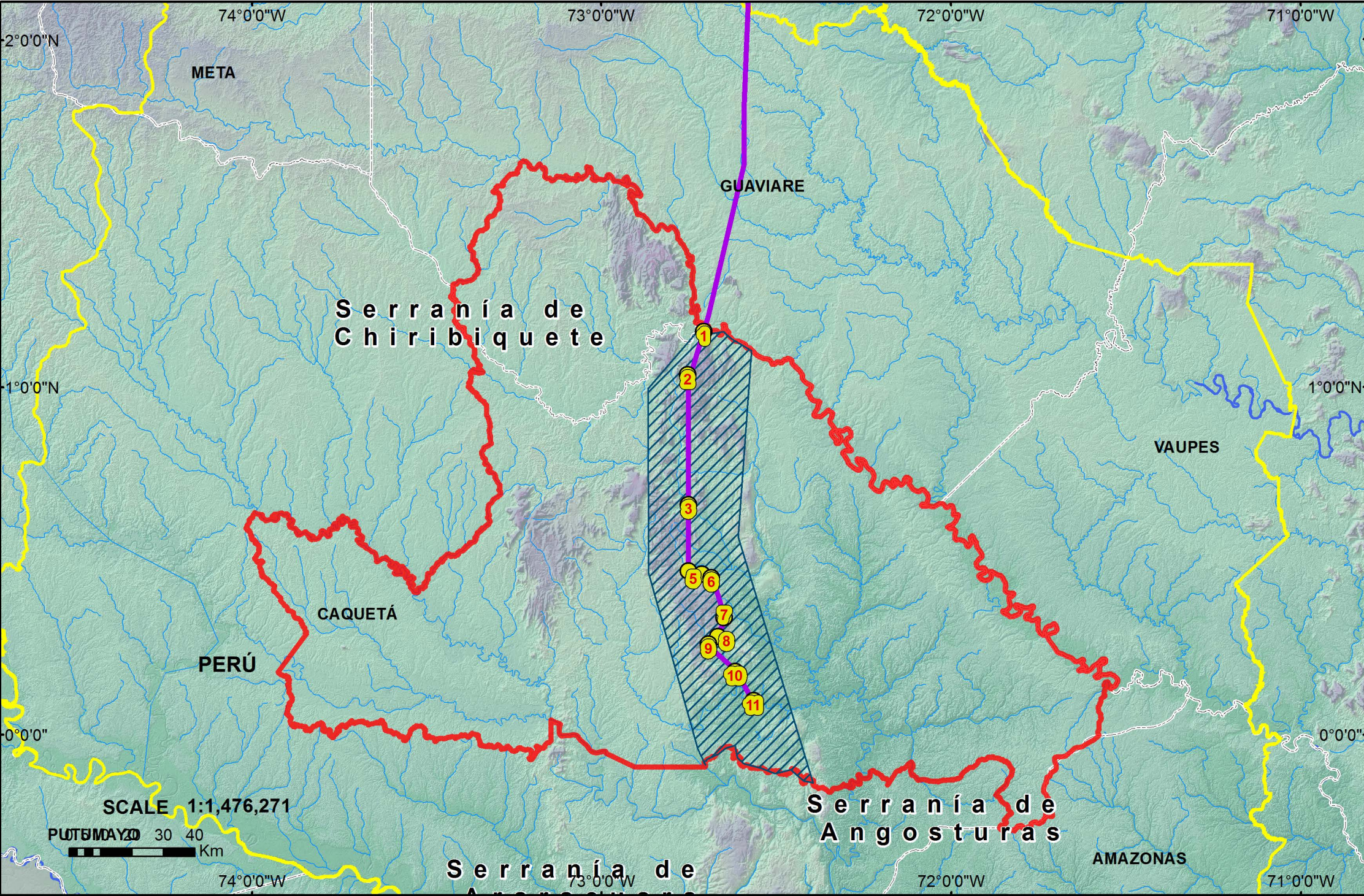
CONVENCIONES

- LINEAMIENTO MAYOR
- DIACLASA - FRACTURA
- LIMITE PARQUE NATURAL DE CHIRIBIQUETE

Elaborado por
GERMÁN VARGAS CUERVO
GEÓLOGO, PhD.
2016




Proyección: UTM, Esferoide WGS84,
Datum WGS84, UTM zona 18 Norte



THE FLIGHT PATH TO BE REGULATED OVER CHIRIBIQUETE NATIONAL PARK

LEGEND

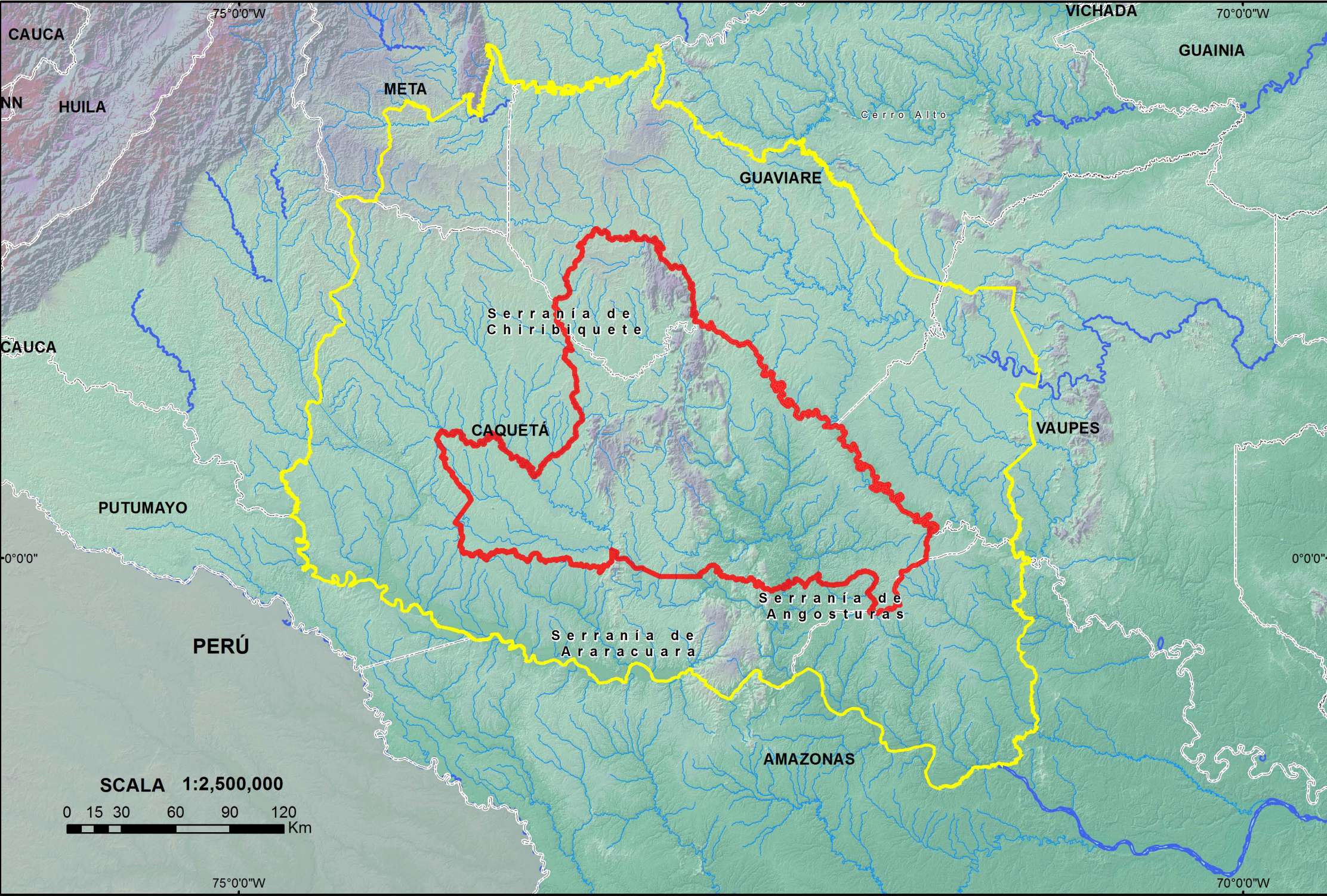
- Chiribiquete National Park
- Buffer zone
- Flight path
- Points of observation
- Observation area
- Rivers



SECTOR MANAGEMENT FOR THE BUFFER ZONE

LEGEND

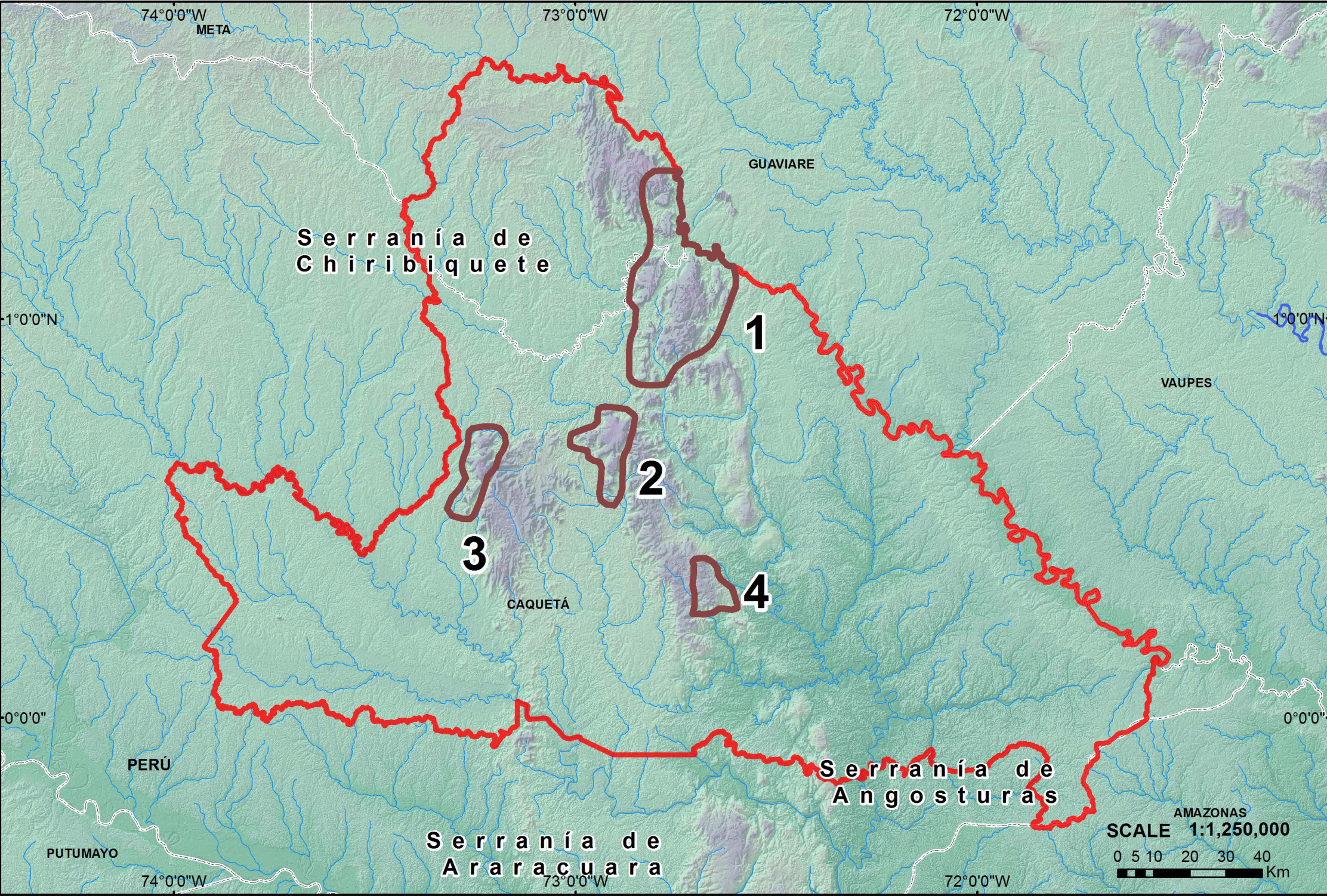
- | | | | |
|---|----------------------------|---|-------------------|
|  | Chiribiquete National Park |  | Rivers |
|  | Buffer Zone |  | Department limits |



CHIRIBIQUETE NATIONAL PARK AND BUFFER ZONE LIMITS

LEGEND

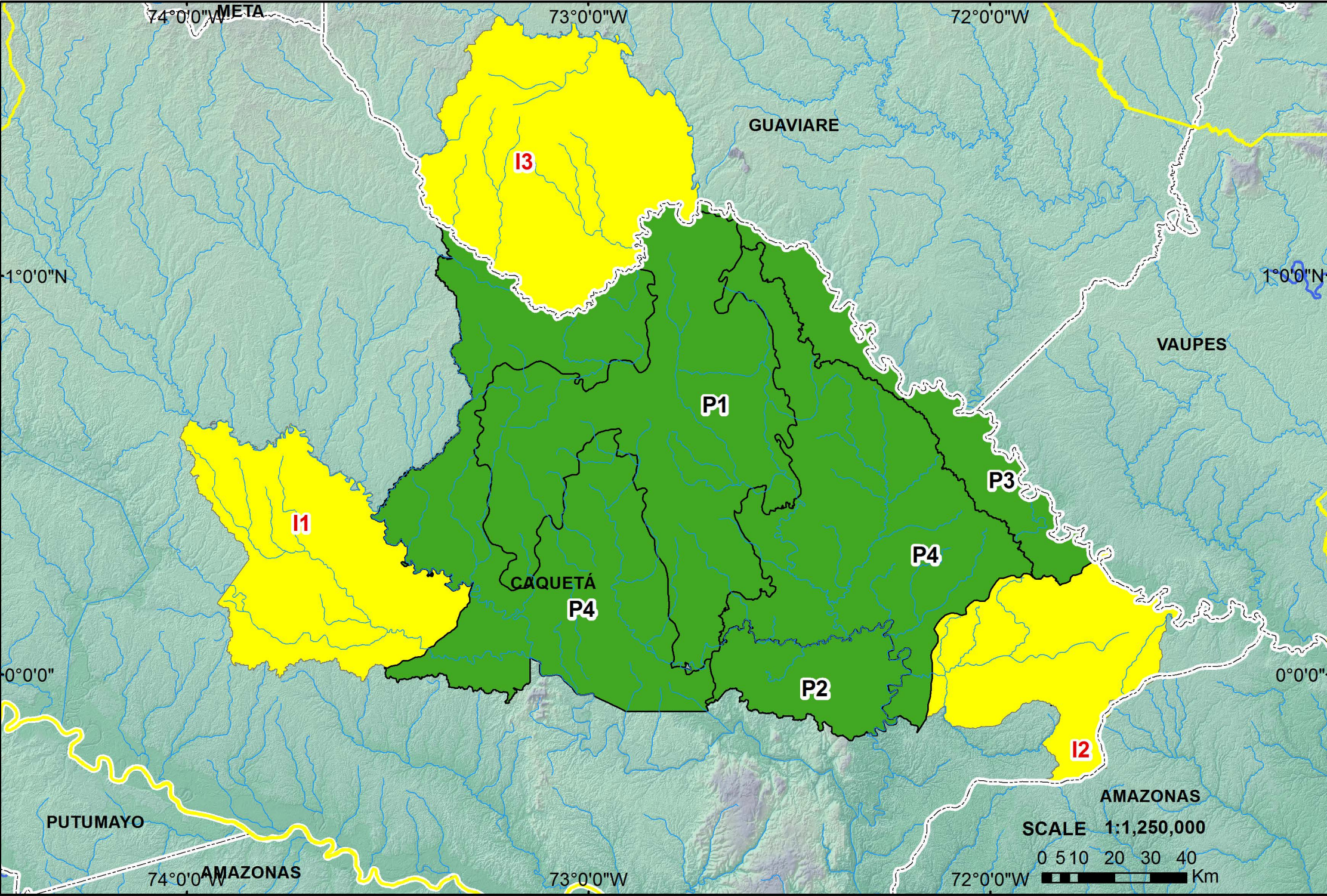
- Chiribiquete National Park
- Department limits
- Buffer zone
- Rivers



ZONATION OF POTENTIAL PICTOGRAPHIC MURALS (ROCK ART)



Legend




- Outcrops of quartzite rock with lithology with stratigraphic segments
- Department limits
- Chiribiquete National Park
- Rivers

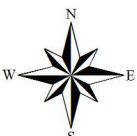



**CHIRIBIQUETE NATURAL PARK ZONIFICATION
LEGEND**

Zonification

-  Intangible zone
-  Primitive zone

-  Buffer zone
-  Department limits
-  Rivers





LOCATION OF SITES AND AREAS OF CULTURAL INTEREST IN THE CHIRIBIQUETE NATIONAL PARK AND ITS AREA BUFFER ZONE

LEGEND

Potential archaeological zones


- Petroglyphs
- pictography

- Archaeological sites

- Chiribiquete National Park
- Buffer zone

- Department limits

- Rivers



ETNOHISTORICAL AND ETHNOGRAPHIC MAP

LEGEND

-  Malokas
-  Chiribiquete National Park
-  Buffer zone
-  Department limits
-  Rivers



COORDINATE SYSTEM: WGS 1984 UTM Zone 18N
WKID: 32618 Authority: EPSG
Projection: Transverse Mercator
Linear Unit: Meter (1.0)



