














## The Wadden Sea

- |   |   |
|---|---|
|  World Heritage property |  Lakes and Rivers  |
|  Salt Marsh              |  Peatland          |
|  Dune, Beach and Sand    |  Geest             |
|  Rural area and Marsh    |  Marsh             |
|  Intertidal area         |  National Boundary |
|  Depth < 10 m            |   |
|  Depth 10 - 20 m         |   |
|  Depth > 20 m            |   |



0 10 20 30 40 50 Km