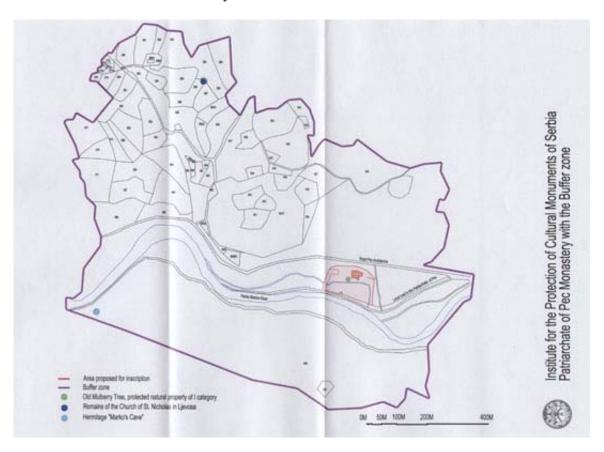
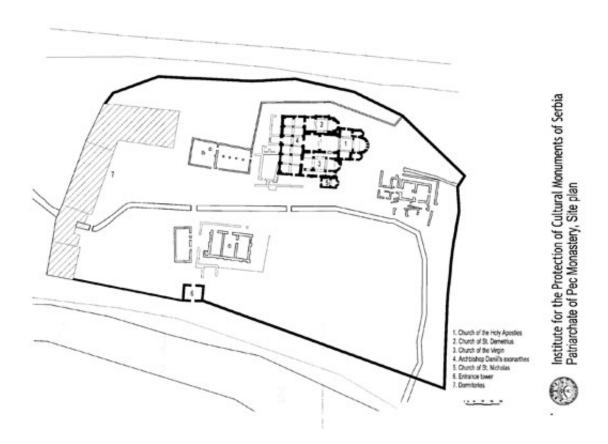
## e. Maps and/or plans showing boundary of area proposed for inscription and of any buffer zone

## **Attachment 5**

- Patriarchate of Peć Monastery with the buffer zone

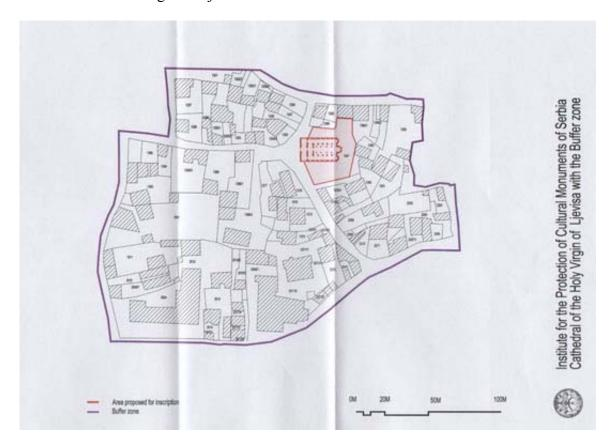


- Site plan of the Patriarchate of Peć Monastery

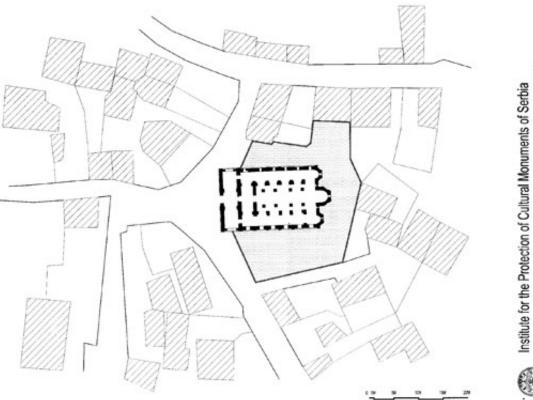


## **Attachment 6**

- Church of the Virgin of Ljeviša with the buffer zone



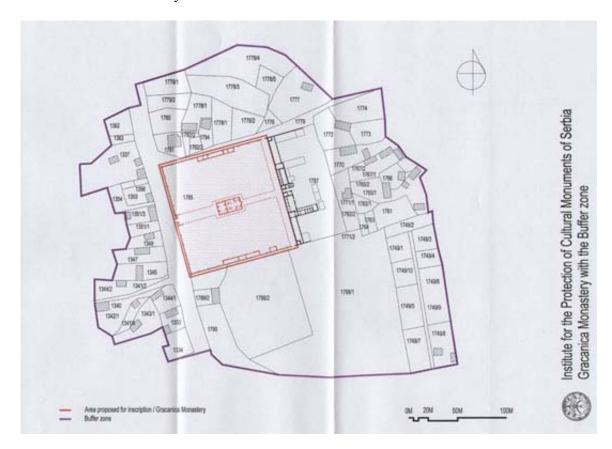
Site plan of the Church of the Virgin of Ljeviša



Institute for the Protection of Cultural Monuments of Serbia Cathedral of the Holy Virgin of Ljevisa, Site plan of the church

## Attachment 7

- Gračanica Monastery with the buffer zone



- Site plan of the Gračanica Monastery

